Planning and Environment Act 1987

HOBSONS BAY PLANNING SCHEME

AMENDMENT C137hbay

INSTRUCTION SHEET

The planning authority for this amendment is the Hobsons Bay City Council.

The Hobsons Bay Planning Scheme is amended as follows:

Planning Scheme Maps

The Planning Scheme Maps are amended by a total of 2 attached map sheets.

Overlay Maps

1. Amend Planning Scheme Map No 4HO and 5HO in the manner shown on the attached map marked "Hobsons Bay Planning Scheme, Amendment C137hbay.

Planning Scheme Ordinance

The Planning Scheme Ordinance is amended as follows:

- 2. In **Overlays** Clause 43.01, replace Schedule 1 with a new Schedule 1 in the form of the attached document.
- 3. In **Operational Provisions** Clause 72.04, replace the Schedule with a new Schedule in the form of the attached document.
- 4. In **Operational Provisions** Clause 72.08, replace the Schedule with a new Schedule in the form of the attached document.

End of document

Planning and Environment Act 1987

HOBSONS BAY PLANNING SCHEME

AMENDMENT C137hbay

EXPLANATORY REPORT

Who is the planning authority?

This amendment has been prepared by the Hobsons Bay City Council, the planning authority for this amendment.

Land affected by the amendment

The amendment applies to the land with identified heritage significance within the draft Spotswood Activity Centre Structure Plan area shown in Figure 1 below.

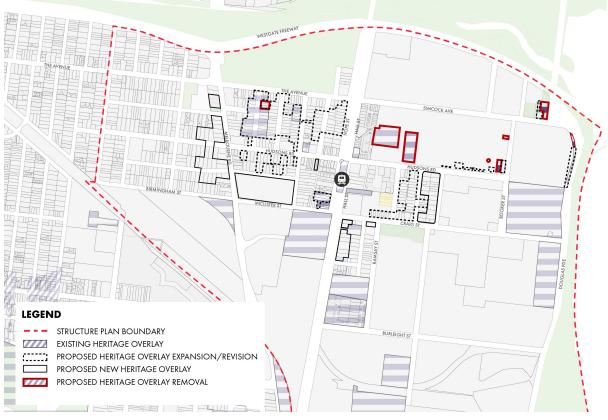


Figure 1: Land affected by the amendment (black solid and dotted, and red outline).

What the amendment does

The amendment implements the key findings of the 'Spotswood Activity Centre Structure Plan Heritage Review 2023' into the Hobsons Bay Planning Scheme through the application of heritage overlays.

Specifically, the amendment proposes the following changes to the Hobsons Bay Planning Scheme:

• Update the Schedule to Clause 43.01 Heritage Overlay as outlined in the table below to reflect the findings of the '*Spotswood Activity Centre Structure Plan Heritage Review 2023*' and add properties to either an existing or new HO or remove properties from a HO':

Existing Heritage Overlay (HO)	Properties proposed for inclusion in existing HO
HO30 Spotswood Residential Heritage Precinct (existing HO)	Area generally bounded by The Avenue, Hope Street and Hudsons Road, Hudsons Road, Robert Street, Reed Street and Melbourne Road, and Hudsons Road, Raleigh Street and Craig Street, Spotswood (See Attachment 1 for list of all properties)
HO46 AGM Factor Complex (Former)	1 (part), 8 (part) and 21 (part) Simcock Avenue, Spotswood
Proposed Heritage Overlay (HO)	Properties proposed for inclusion in new HO
HO323 War Service Homes Commission Precinct	Melbourne Road (part), Hudsons Road (part), Reed Street (part), Spotswood
HO324 Alloa Park Estate Precinct	154-156, 158, 160, 162, 164, 166, 168A, 168B, and 170 Hall Street, Spotswood
HO325 Australian Glass Manufacturers' Housing Heritage Precinct	Bernard and Robb Streets, Spotswood (including 36 Craig Street)
HO326 Spotswood State School No. 3659	598 Melbourne Road, Spotswood
HO327 Shops 87-89 Hudsons Road	87-89 Hudsons Road, Spotswood
HO328 Baco Food Products Factory	121-129 Craig Street, Spotswood
Existing Heritage Overlay (HO)	Properties proposed for removal from Existing HO
HO30 Spotswood Residential Heritage Precinct	24, 26 and 28 George Street, Spotswood
HO46 AGM Factor Complex (Former)	1(part), 8 (part), 21 (part) and 71 (part) and Simcock Avenue, Spotswood due to buildings demolished and to reflect correct extent of heritage buildings
HO153 Hugh Lennon Agricultural Implement Works (part)	71 (part) Simcock Avenue, Spotswood

Please refer to Attachment 1 for all properties affected by the proposed heritage overlay changes.

- Update the Schedule to Clause 43.01 Heritage Overlay to include the existing incorporated heritage guidelines in Clause 72.04:
 - Cox's Garden Heritage Precinct Heritage Design Guidelines 2020
 - Ferguson Street Civic and Commercial Heritage Precinct Heritage Design Guidelines 2020
 - o Government Survey Heritage Precinct Heritage Design Guidelines 2020
 - Hannan's Farm (Ramsgate Estate) and Williamstown Beach Heritage Precincts Heritage Design Guidelines 2020
 - Housing Commission of Victoria Estates Heritage Precincts Heritage Design Guidelines 2020

- o Nelson Place Heritage Precinct Heritage Design Guidelines 2020
- Newport and Spotswood Residential Heritage Precincts Heritage Design Guidelines 2020
- o Private Survey Heritage Precinct Heritage Design Guidelines 2020
- Amend planning overlay maps 4HO and 5HO to expand and include new or revised Heritage Overlays.
- Amend Schedule to Clause 72.04 to include statement of significance as incorporated documents in accordance to Planning Practice Note 1 Applying heritage overlays for:
 - o HO30 Spotswood Residential Heritage Precinct
 - o HO46 Melbourne Glass Bottle Works
 - o HO323 War Service Homes Commission Precinct
 - o HO324 Alloa Park Estate Precinct
 - o HO325 Australian Glass Manufacturers' Housing Heritage Precinct
 - HO326 Spotswood State School No. 3659
 - o HO327 Shops 87-89 Hudsons Road
 - HO328 Baco Food Products Factory
- Amend Schedule to Clause 72.08 to include 'Spotswood Activity Centre Structure Plan Heritage Review 2023' as a background report.

Strategic assessment of the amendment

Why is the amendment required?

The amendment is required to implement the findings of the 'Spotswood Activity Centre Structure Plan Heritage Review 2023' (the heritage review) into the Hobsons Bay Planning Scheme. The heritage review has been undertaken to assess the heritage significance of land within the draft 'Spotswood Activity Centre Structure Plan 2022' (the draft Structure Plan).

The heritage review was undertaken in 2021 and 2022 and identified 196 additional properties of local heritage significance to be included in the existing or new heritage overlays and 7 properties to be removed either wholly or in part from the existing heritage overlays due to demolition of associated buildings or currently not reflecting the correct extent of heritage fabric. The heritage review has been updated in 2023 in response to planning panel recommendations.

This amendment is required to implement the recommendations of the heritage review and protect locally significant heritage places. The amendment is supported by Plan Melbourne Direction 4.4 and Hobsons Bay's local policy 15.03-1L to respect, recognise and conserve heritage places when managing growth and change.

The Planning Policy Framework translation undertaken via Amendment C131hbay included the translation of local heritage policies to heritage precinct design guidelines. While these were included in Clause 72.04 (Incorporated Documents), an administrative error meant that the design guidelines were not referred to in the schedule to Clause 43.01. This amendment therefore proposes to correct the schedule to Clause 43.01 by including the incorporated documents.

How does the amendment implement the objectives of planning in Victoria?

The amendment implements the objectives in section 4(1) and 12(1)a of the *Planning and Environment Act 1987* (the Act) in particular:

- To provide for the fair, orderly, economic and sustainable use, and development of land.
- To conserve and enhance those buildings, areas or other places which are of scientific, aesthetic, architectural or historical interest, or otherwise of special cultural value.
- To balance the present and future interests of all Victorians.

The amendment implements these objectives by identifying and protecting heritage places in Spotswood and ensuring an orderly planning framework.

How does the amendment address any environmental, social and economic effects?

It is expected that the amendment will have positive environmental, social and economic outcomes for Hobsons Bay City Council.

Environmental Effects

The conservation of heritage buildings can have environmental sustainability benefits. Reduction in energy usage associated with demolition, and minimising waste disposal from demolition and new construction to landfill can be achieved through the conservation of heritage buildings. Retaining and adapting heritage buildings promotes sustainable development by conserving the embodied energy in the existing buildings.

Social Effects

The amendment recognises the importance of locally significant heritage places within Spotswood. Heritage buildings engender a sense of place and connection in communities that contributes to wellbeing. The recognition of buildings with heritage significance contributes to an understanding of the cultural heritage of Spotswood for present and future generations.

Economic Effects

The protection of heritage places brings economic benefits as it strengthens the attractiveness and identify of an area which can encourage tourism. The amendment should also increase certainty and facilitate decision making and minimise time delays in planning.

Does the amendment address relevant bushfire risk?

The precinct is not located in an area subject to bushfire risk.

Does the amendment comply with the requirements of any Minister's Direction applicable to the amendment?

The amendment complies with all Ministerial Directions under Section 12 of the Act. Specifically, the amendment has considered and complies with the following Ministerial Directions:

Ministerial Direction - The Form and Content of Planning Schemes

This Amendment was prepared and presented in accordance with the style guide and drafting instructions in this direction.

Ministerial Direction No. 9, Metropolitan Strategy

The Metropolitan Strategy (Plan Melbourne 2017-2050) provides strong support for the protection of places with heritage significance.

Plan Melbourne has guided the Planning Policy Framework for Metropolitan Melbourne, which encourages protecting and celebrating the city's heritage.

The planning policy framework outlined in Plan Melbourne has underpinned the amendment as outlined below.

- The amendment achieves Direction 2.4 (Facilitate decision-making processes for housing in the right locations) through application of new and amended heritage overlays, which will ensure that housing and development in the Spotswood is delivered in appropriate locations
- The amendment achieves Direction 4.4.1 (Recognise the value of heritage when managing growth and change) through the application of new and amended heritage overlays to protect buildings with identified heritage values

Overall, Amendment C137hbay will not compromise the implementation of the Metropolitan Strategy.

Ministerial Direction No. 11, Strategic Assessment of Amendments

The amendment has been strategically assessed and justified in accordance with Ministerial Direction 11.

Ministerial Direction No. 14 Port Environs

The expansion of existing heritage overlays and introduction of new heritage overlays to protect and conserve buildings of heritage significance will not introduce additional sensitive uses or intensify existing sensitive uses within the designated port environs area. The views of Port of Melbourne have been sought and raised no objection. The views of the Minister for Port will be sought as part of the amendment process.

Ministerial Direction No. 15, The Planning Scheme Amendment Process

This amendment will follow the set times and steps specified for planning scheme amendments under this Direction.

Ministerial Direction No. 19, Information requirements for Amendments that may result in impacts on the environment, amenity and human health

The Amendment affects land that is potentially contaminated and that is within a buffer or separation distance for an industry. EPA advised that the amendment was unlikely to impact on the environment, amenity or human health.

Ministerial Direction 20 Major Hazard Facilities

As part of the proposed heritage overlay changes are within the threshold distance to Major Hazard Facilities, the views of WorkSafe Victoria and the Minister for Economic Development have been sought and raised no objection.

How does the amendment support or implement the Planning Policy Framework and any adopted State policy?

The amendment supports the following policies within the Planning Policy Framework:

- Clause 15.03S (Heritage conservation) The amendment is supported by the '*Spotswood Activity Centre Structure Plan Heritage Review 2023*' which has identified additional properties of local heritage significance.
- Clause 15.03-1L (Heritage conservation) The amendment seeks to include additional properties within the heritage overlays in line with the 'Spotswood Activity Centre Structure Plan Heritage Review 2023'.

How does the amendment support or implement the Municipal Planning Strategy?

The amendment supports the Municipal Planning Strategy as outlined below:

• Clause 02.03-5 (Built environment and heritage) – The amendment will protect local heritage identified in the '*Spotswood Activity Centre Structure Plan Heritage Review 2023*' through application of new and amended heritage overlays.

Does the amendment make proper use of the Victoria Planning Provisions?

The amendment makes appropriate use of the various overlay tools available under the Victorian Planning Provisions to achieve the strategic objectives of the Scheme. Application of new and amended heritage overlays will manage built form and ensure local heritage is protected.

How does the amendment address the views of any relevant agency?

A consultation process on the draft 'Spotswood Activity Centre Structure Plan' including the proposed heritage overlay changes was carried out during April and June in 2022, seeking feedback from the community, relevant agencies and stakeholders. The 'Spotswood Activity Centre Structure Plan Heritage Review – Draft Statement of Significance' prepared in 2022 was published as part of the structure plan consultation process. No objections were received from the various State Government departments and agencies in relation to the proposed heritage overlay changes. Relevant agencies also had another opportunity to comment on the amendment as part of the exhibition of C137.

Further feedback was sought from the relevant Ministers and state agencies on this amendment, and they have raised no objection to the proposed changes.

Does the amendment address relevant requirements of the Transport Integration Act 2010?

The amendment will have no significant impact on the transport system and will not be inconsistent with the transport system objectives nor the decision-making principles of the *Transport Integration Act 2010.*

Resource and administrative costs

What impact will the new planning provisions have on the resource and administrative costs of the responsible authority?

The amendment is not expected to impose unreasonable resource or administrative costs on the responsible authority.

Where you may inspect this amendment

Hobsons Bay City Council 115 Civic Parade Altona, Victoria, 3018 Australia

Also, Hobsons Bay City Council's website at: www.hobsonsbay.vic.gov.au

The amendment can also be inspected free of charge at the Department of Environment, Land, Water and Planning website at www.planning.vic.gov.au/public-inspection.

Submissions

Any person who may be affected by the amendment may make a submission to the planning authority. Submissions about the amendment must be received by Wednesday 5 April 2023.

A submission must be sent to:

Hobsons Bay City Council 115 Civic Parade Altona, Victoria, 3018 Australia

Or

Attention: Strategic Planning

EMAIL amendments@hobsonsbay.vic.gov.au

Panel hearing dates

In accordance with clause 4(2) of Ministerial Direction No.15 the following panel hearing dates have been set for this amendment:

- directions hearing: to commence in the week of 26 June 2023
- panel hearing: to commence in the week of 24 July 2023

Attachment 1: Sites affected by Amendment C137hbay

Properties to be included in existing Heritage Overlay precincts

HO30 Spotswood Residential Precinct	Properties proposed to be included in an existing HO
	1 Bolton Street Spotswood 3015
	3 Bolton Street Spotswood 3015
	5 Bolton Street Spotswood 3015
	7 Bolton Street Spotswood 3015
	8 Bolton Street Spotswood 3015
	9 Bolton Street Spotswood 3015
	10 Bolton Street Spotswood 3015
	11 Bolton Street Spotswood 3015
	12 Bolton Street Spotswood 3015
Polton Street	13 Bolton Street Spotswood 3015
Bolton Street	14 Bolton Street Spotswood 3015
	16 Bolton Street Spotswood 3015
	18 Bolton Street Spotswood 3015
	20 Bolton Street Spotswood 3015
	21 Bolton Street Spotswood 3015
	23 Bolton Street Spotswood 3015
	25 Bolton Street Spotswood 3015
	27 Bolton Street Spotswood 3015
	29 Bolton Street Spotswood 3015
	31 Bolton Street Spotswood 3015
	42 Craig Street Spotswood 3015
	44 Craig Street Spotswood 3015
	46 Craig Street Spotswood 3015
	48 Craig Street Spotswood 3015
	50 Craig Street Spotswood 3015
	52 Craig Street Spotswood 3015
	54 Craig Street Spotswood 3015
Craig Street	56 Craig Street Spotswood 3015
	58 Craig Street Spotswood 3015
	60 Craig Street Spotswood 3015
	62 Craig Street Spotswood 3015
	64 Craig Street Spotswood 3015
	66 Craig Street Spotswood 3015
	68 Craig Street Spotswood 3015
	70 Craig Street Spotswood 3015
	7 Forrest Street Spotswood 3015
	9 Forrest Street Spotswood 3015
Forrest Street	10 Forrest Street Spotswood 3015
	11 Forrest Street Spotswood 3015
	12 Forrest Street Spotswood 3015

Hudsons Road 14 Forrest Street Spotswood 3015 15 Forrest Street Spotswood 3015 16 Forrest Street Spotswood 3015 17 Forrest Street Spotswood 3015 20 Forrest Street Spotswood 3015 21 Forrest Street Spotswood 3015 22 Forrest Street Spotswood 3015 22 Forrest Street Spotswood 3015 22 Forrest Street Spotswood 3015 23 Forrest Street Spotswood 3015 37 Hope Street Spotswood 3015 39 Hope Street Spotswood 3015 53 Hope Street Spotswood 3015 53 Hope Street Spotswood 3015 54 Hope Street Spotswood 3015 55 Hope Street Spotswood 3015 61 Hope Street Spotswood 3015 63 Hope Street Spotswood 3015 64 Hope Street Spotswood 3015 65 Hope Street Spotswood 3015 64 Hudsons Road Spotswood 3015 65 Hope Street Spotswood 3015 64 Hudsons Road Spotswood 3015 65 Hope Street Spotswood 3015 64 Hudsons Road Spotswood 3015 65 Hope Street Spotswood 3015 64 Hudsons Road Spotswood 3015 65 Hope Street Spotswood 3015 65 Hope Street Spotswood 3015 67 Hope Street Spotswood 3		13 Forrest Street Spotswood 3015						
Hudsons Road 15 Forrest Street Spotswood 3015 16 Forrest Street Spotswood 3015 17 Forrest Street Spotswood 3015 19 Forrest Street Spotswood 3015 20 Forrest Street Spotswood 3015 21 Forrest Street Spotswood 3015 21 Forrest Street Spotswood 3015 22 Forrest Street Spotswood 3015 24 Forrest Street Spotswood 3015 37 Hope Street Spotswood 3015 39 Hope Street Spotswood 3015 39 Hope Street Spotswood 3015 53 Hope Street Spotswood 3015 53 Hope Street Spotswood 3015 55 Hope Street Spotswood 3015 55 Hope Street Spotswood 3015 55 Hope Street Spotswood 3015 61 Hope Street Spotswood 3015 56 Hope Street Spotswood 3015 63 Hope Street Spotswood 3015 66 Hope Street Spotswood 3015 64 Hudsons Road Spotswood 3015 67 Hope Street Spotswood 3015 65 Hope Street Spotswood 3015 67 Hope Street Spotswood 3015 66 Hope Street Spotswood 3015 67 Hope Street Spotswood 3015 67 Hope Street Spotswood 3015 104 Hudsons Road Spotswood 3015 105 Hudsons Road Spotswood 3015 113 Hudsons Road Spotswood 3015 113 Hudsons Road Spotswood 3015 125 Hudsons Road Spotswood 3015 125 Hudsons Road Spotswood 3015 125 Hudsons Road Spotswood 3015<		· · · · ·						
16 Forrest Street Spotswood 301517 Forrest Street Spotswood 301519 Forrest Street Spotswood 301520 Forrest Street Spotswood 301521 Forrest Street Spotswood 301522 Forrest Street Spotswood 301524 Forrest Street Spotswood 301537 Hope Street Spotswood 301539 Hope Street Spotswood 301553 Hope Street Spotswood 301553 Hope Street Spotswood 301553 Hope Street Spotswood 301555 Hope Street Spotswood 301556 Hope Street Spotswood 301557 Hope Street Spotswood 301561 Hope Street Spotswood 301563 Hope Street Spotswood 301564 Hudsons Road Spotswood 301565 Hope Street Spotswood 301564 Hudsons Road Spotswood 301565 Hope Street Spotswood 301571 Hudsons Road Spotswood 3015105 Hudsons Road Spotswood 3015113 Hudsons Road Spotswood 3015125 Hudsons Road Spotswood 3015126 Hudsons Road Spotswood 3015127 Hudsons Road Spotswood 3015128 Hudsons Road Spotswood 3015137 Hudsons Road Spotswood 3015137 Hudsons Road Spotswood 3015138 Hudsons Road Spotswood 301513		· · · · · · · · · · · · · · · · · · ·						
Hope Street 17 Forrest Street Spotswood 3015 19 Forrest Street Spotswood 3015 20 Forrest Street Spotswood 3015 21 Forrest Street Spotswood 3015 22 Forrest Street Spotswood 3015 22 Forrest Street Spotswood 3015 37 Hope Street Spotswood 3015 37 Hope Street Spotswood 3015 39 Hope Street Spotswood 3015 53 Hope Street Spotswood 3015 55 Hope Street Spotswood 3015 55 Hope Street Spotswood 3015 55 Hope Street Spotswood 3015 56 Hope Street Spotswood 3015 61 Hope Street Spotswood 3015 61 Hope Street Spotswood 3015 63 Hope Street Spotswood 3015 63 Hope Street Spotswood 3015 64 Hudsons Road Spotswood 3015 64 Hudsons Road Spotswood 3015 67 Hope Street Spotswood 3015 65 Hope Street Spotswood 3015 105 Hudsons Road Spotswood 3015 105 Hudsons Road Spotswood 3015 105 Hudsons Road Spotswood 3015 111 Hudsons Road Spotswood 3015 123 Hudsons Road Spotswood 3015 125 Hudsons Road Spotswood 3015 124 Hudsons Road Spotswood 3015 127 Hudsons Road Spotswood 3015 135 Hudsons Road Spotswood 3015 127 Hudsons Road Spotswood 3015 135 Hudsons Road Spotswood 3015 137 Hudsons Road Spotswood 3015 137 Hudsons Road Spotswood 30								
19 Forrest Street Spotswood 3015 20 Forrest Street Spotswood 3015 21 Forrest Street Spotswood 3015 22 Forrest Street Spotswood 3015 24 Forrest Street Spotswood 3015 24 Forrest Street Spotswood 3015 37 Hope Street Spotswood 3015 39 Hope Street Spotswood 3015 53 Hope Street Spotswood 3015 53 Hope Street Spotswood 3015 53 Hope Street Spotswood 3015 55 Hope Street Spotswood 3015 57 Hope Street Spotswood 3015 61 Hope Street Spotswood 3015 63 Hope Street Spotswood 3015 64 Hope Street Spotswood 3015 65 Hope Street Spotswood 3015 64 Hope Street Spotswood 3015 65 Hope Street Spotswood 3015 64 Hope Street Spotswood 3015 65 Hope Street Spotswood 3015 64 Hope Street Spotswood 3015 65 Hope Street Spotswood 3015 64 Hodsons Road Spotswood 3015 104 Hudsons Road Spotswood 3015 105 Hudsons Road Spotswood 3015 111 Hudsons Road Spotswood 3015 122 Hudsons Road Spotswood 3015 123 Hudsons Road Spotswood 3015 124 Hudsons Road Spotswood 3015 125 Hudsons								
20 Forrest Street Spotswood 301521 Forrest Street Spotswood 301522 Forrest Street Spotswood 301524 Forrest Street Spotswood 301537 Hope Street Spotswood 301539 Hope Street Spotswood 301541 Hope Street Spotswood 301553 Hope Street Spotswood 301555 Hope Street Spotswood 301555 Hope Street Spotswood 301557 Hope Street Spotswood 301559 Hope Street Spotswood 301561 Hope Street Spotswood 301563 Hope Street Spotswood 301564 Hope Street Spotswood 301565 Hope Street Spotswood 301566 Hope Street Spotswood 301567 Hope Street Spotswood 301568 Hope Street Spotswood 301569 Hope Street Spotswood 301561 Hope Street Spotswood 301562 Hope Street Spotswood 301563 Hope Street Spotswood 301564 Hudsons Road Spotswood 301565 Hope Street Spotswood 3015104 Hudsons Road Spotswood 3015105 Hudsons Road Spotswood 3015105 Hudsons Road Spotswood 3015114 Hudsons Road Spotswood 3015125 Hudsons Road Spotswood 3015126 Hudsons Road Spotswood 3015127 Hudsons Road Spotswood 3015128 Hudsons Road Spotswood 3015137 Hudsons Road Spotswood 3015137 Hudsons Road Spotswood 3015136 Hudsons Road Spotswood 3015137 Hudsons Road Spotswood 3015137 Hudsons Road Spotswood 3015136 Hudsons Road Spotswood 3015137 Hudsons Road Spotswood 3015137 Hudsons Road Spotswood 3015138 Hudsons Road Spotswood 3015137 Hudso								
11 Forrest Street Spotswood 301522 Forrest Street Spotswood 301524 Forrest Street Spotswood 301524 Forrest Street Spotswood 301537 Hope Street Spotswood 301539 Hope Street Spotswood 301539 Hope Street Spotswood 301539 Hope Street Spotswood 301555 Hope Street Spotswood 301555 Hope Street Spotswood 301557 Hope Street Spotswood 301559 Hope Street Spotswood 301561 Hope Street Spotswood 301561 Hope Street Spotswood 301563 Hope Street Spotswood 301510 Hudsons Road Spotswood 301510 Hudsons Road Spotswood 3015111 Hudsons Road Spotswood 3015123 Hudsons Road Spotswood 3015123 Hudsons Road Spotswood 3015123 Hudsons Road Spotswood 3015124 Hudsons Road Spotswood 3015125 Hudsons Road Spotswood 3015127 Hudsons Road Spotswood 3015128 Hudsons Road Spotswood 3015 <t< td=""><td></td><td></td></t<>								
22 Forrest Street Spotswood 301524 Forrest Street Spotswood 301537 Hope Street Spotswood 301539 Hope Street Spotswood 301539 Hope Street Spotswood 301553 Hope Street Spotswood 301553 Hope Street Spotswood 301554 Hope Street Spotswood 301555 Hope Street Spotswood 301557 Hope Street Spotswood 301561 Hope Street Spotswood 301563 Hope Street Spotswood 301564 Hope Street Spotswood 301565 Hope Street Spotswood 301567 Hope Street Spotswood 3015104 Hudsons Road Spotswood 3015105 Hudsons Road Spotswood 3015111 Hudsons Road Spotswood 3015123 Hudsons Road Spotswood 3015124 Hudsons Road Spotswood 3015125 Hudsons Road Spotswood 3015126 Hudsons Road Spotswood 3015127 Hudsons Road Spotswood 3015128 Hudsons Road Spotswood 3015137								
24 Forrest Street Spotswood 301537 Hope Street Spotswood 301539 Hope Street Spotswood 301541 Hope Street Spotswood 301553 Hope Street Spotswood 301555 Hope Street Spotswood 301555 Hope Street Spotswood 301557 Hope Street Spotswood 301561 Hope Street Spotswood 301563 Hope Street Spotswood 301564 Hudsons Road Spotswood 301565 Hope Street Spotswood 301567 Hope Street Spotswood 3015104 Hudsons Road Spotswood 3015105 Hudsons Road Spotswood 3015111 Hudsons Road Spotswood 3015121 Hudsons Road Spotswood 3015123 Hudsons Road Spotswood 3015124 Hudsons Road Spotswood 3015125 Hudsons Road Spotswood 3015126 Hudsons Road Spotswood 3015127 Hudsons Road Spotswood 3015128 Hudsons Road Spotswood 3015137 Hudsons Road Spotswood 301513								
37 Hope Street Spotswood 301539 Hope Street Spotswood 301541 Hope Street Spotswood 301553 Hope Street Spotswood 301553 Hope Street Spotswood 301555 Hope Street Spotswood 301557 Hope Street Spotswood 301559 Hope Street Spotswood 301561 Hope Street Spotswood 301563 Hope Street Spotswood 301563 Hope Street Spotswood 301564 Hope Street Spotswood 301565 Hope Street Spotswood 301565 Hope Street Spotswood 301567 Hope Street Spotswood 3015104 Hudsons Road Spotswood 3015105 Hudsons Road Spotswood 3015113 Hudsons Road Spotswood 3015123 Hudsons Road Spotswood 3015126 Hudsons Road Spotswood 3015127 Hudsons Road Spotswood 3015128 Hudsons Road Spotswood 3015135 Hudsons Road Spotswood 3015137 Hudsons Road Spots								
39 Hope Street Spotswood 301541 Hope Street Spotswood 301553 Hope Street Spotswood 301553 Hope Street Spotswood 301555 Hope Street Spotswood 301557 Hope Street Spotswood 301561 Hope Street Spotswood 301563 Hope Street Spotswood 301563 Hope Street Spotswood 301564 Hope Street Spotswood 301565 Hope Street Spotswood 301565 Hope Street Spotswood 301567 Hope Street Spotswood 301567 Hope Street Spotswood 301567 Hope Street Spotswood 3015104 Hudsons Road Spotswood 3015105 Hudsons Road Spotswood 3015105 Hudsons Road Spotswood 3015111 Hudsons Road Spotswood 3015121 Hudsons Road Spotswood 3015123 Hudsons Road Spotswood 3015124 Hudsons Road Spotswood 3015125 Hudsons Road Spotswood 3015126 Hudsons Road Spotswood 3015127 Hudsons Road Spotswood 3015127 Hudsons Road Spotswood 3015137 Hudsons Road Spotswood 301514 Raleigh Street Spotswood 30151								
41 Hope Street Spotswood 3015 53 Hope Street Spotswood 3015 55 Hope Street Spotswood 3015 57 Hope Street Spotswood 3015 61 Hope Street Spotswood 3015 63 Hope Street Spotswood 3015 64 Hope Street Spotswood 3015 65 Hope Street Spotswood 3015 67 Hope Street Spotswood 3015 104 Hudsons Road Spotswood 3015 105 Hudsons Road Spotswood 3015 105 Hudsons Road Spotswood 3015 111 Hudsons Road Spotswood 3015 112 Hudsons Road Spotswood 3015 123 Hudsons Road Spotswood 3015 124 Hudsons Road Spotswood 3015 125 Hudsons Road Spotswood 3015 126 Hudsons Road Spotswood 3015 127 Hudsons Road Spotswood 3015 128 Hudsons Road Spotswood 3015 137 Hud		37 Hope Street Spotswood 3015						
53 Hope Street Spotswood 3015 55 Hope Street Spotswood 3015 57 Hope Street Spotswood 3015 59 Hope Street Spotswood 3015 61 Hope Street Spotswood 3015 63 Hope Street Spotswood 3015 63 Hope Street Spotswood 3015 65 Hope Street Spotswood 3015 65 Hope Street Spotswood 3015 67 Hope Street Spotswood 3015 67 Hope Street Spotswood 3015 67 Hope Street Spotswood 3015 104 Hudsons Road Spotswood 3015 105 Hudsons Road Spotswood 3015 105 Hudsons Road Spotswood 3015 111 Hudsons Road Spotswood 3015 112 Hudsons Road Spotswood 3015 123 Hudsons Road Spotswood 3015 123 Hudsons Road Spotswood 3015 125 Hudsons Road Spotswood 3015 127 Hudsons Road Spotswood 3015 128 Hudsons Road Spotswood 3015 135 Hudsons Road Spotswood 3015 137 Hud		39 Hope Street Spotswood 3015						
55 Hope Street Spotswood 3015Hope Street57 Hope Street Spotswood 301559 Hope Street Spotswood 301561 Hope Street Spotswood 301563 Hope Street Spotswood 301565 Hope Street Spotswood 301567 Hope Street Spotswood 3015104 Hudsons Road Spotswood 3015105 Hudsons Road Spotswood 3015105 Hudsons Road Spotswood 3015111 Hudsons Road Spotswood 3015112 Hudsons Road Spotswood 3015123 Hudsons Road Spotswood 3015124 Hudsons Road Spotswood 3015125 Hudsons Road Spotswood 3015127 Hudsons Road Spotswood 3015128 Hudsons Road Spotswood 3015137 Hudsons Road Spotswood 3015138 Haleigh Street Spotswood 301514 Raleigh Street Spotswood 301515 Hudsons Road Spotswood 301515 Hudsons Road Spotswood 301515 Hudsons Road Spo		41 Hope Street Spotswood 3015						
Hope Street57 Hope Street Spotswood 301559 Hope Street Spotswood 301561 Hope Street Spotswood 301563 Hope Street Spotswood 301565 Hope Street Spotswood 301567 Hope Street Spotswood 301541 Hudsons Road Spotswood 301543 Hudsons Road Spotswood 3015104 Hudsons Road Spotswood 3015105 Hudsons Road Spotswood 3015105 Hudsons Road Spotswood 3015111 Hudsons Road Spotswood 3015112 Hudsons Road Spotswood 3015113 Hudsons Road Spotswood 3015123 Hudsons Road Spotswood 3015123 Hudsons Road Spotswood 3015125 Hudsons Road Spotswood 3015127 Hudsons Road Spotswood 3015128 Hudsons Road Spotswood 3015137 Hudsons Road Spotswood 3015138 Raleigh Street Spotswood 301510 Raleigh Street Spotswood 301512 Raleigh Street Spotswood 3015		53 Hope Street Spotswood 3015						
59 Hope Street Spotswood 301561 Hope Street Spotswood 301563 Hope Street Spotswood 301565 Hope Street Spotswood 301567 Hope Street Spotswood 301541 Hudsons Road Spotswood 301543 Hudsons Road Spotswood 3015104 Hudsons Road Spotswood 3015105 Hudsons Road Spotswood 3015105 Hudsons Road Spotswood 3015111 Hudsons Road Spotswood 3015112 Hudsons Road Spotswood 3015123 Hudsons Road Spotswood 3015125 Hudsons Road Spotswood 3015127 Hudsons Road Spotswood 3015128 Hudsons Road Spotswood 3015135 Hudsons Road Spotswood 3015137 Hudsons Road Spotswood 3015138 Raleigh Street Spotswood 3015142 Raleigh Street Spotswood 3015153 Hudsons Road Spotswood 3015154 Raleigh Street Spotswood 3015155 Raleigh Street Spotswood 3015155 Raleigh Street Spotswood 3015155 Raleigh Street Spot		55 Hope Street Spotswood 3015						
61 Hope Street Spotswood 301563 Hope Street Spotswood 301565 Hope Street Spotswood 301567 Hope Street Spotswood 301541 Hudsons Road Spotswood 301543 Hudsons Road Spotswood 3015104 Hudsons Road Spotswood 3015105 Hudsons Road Spotswood 3015105 Hudsons Road Spotswood 3015111 Hudsons Road Spotswood 3015112 Hudsons Road Spotswood 3015113 Hudsons Road Spotswood 3015124 Hudsons Road Spotswood 3015125 Hudsons Road Spotswood 3015126 Hudsons Road Spotswood 3015127 Hudsons Road Spotswood 3015128 Hudsons Road Spotswood 3015137 Hudsons Road Spotswood 301510 Raleigh Street Spotswood 3015112 Raleigh Street Spotswood 301512 Raleigh Street Spotswood 3015	Hope Street	57 Hope Street Spotswood 3015						
63 Hope Street Spotswood 301565 Hope Street Spotswood 301567 Hope Street Spotswood 301541 Hudsons Road Spotswood 301543 Hudsons Road Spotswood 3015104 Hudsons Road Spotswood 3015105 Hudsons Road Spotswood 3015105 Hudsons Road Spotswood 3015111 Hudsons Road Spotswood 3015112 Hudsons Road Spotswood 3015121 Hudsons Road Spotswood 3015123 Hudsons Road Spotswood 3015124 Hudsons Road Spotswood 3015125 Hudsons Road Spotswood 3015126 Hudsons Road Spotswood 3015127 Hudsons Road Spotswood 3015128 Hudsons Road Spotswood 3015137 Hudsons Road Spotswood 3015138 Raleigh Street Spotswood 301510 Raleigh Street Spotswood 301512 Raleigh Street Spotswood 3015		59 Hope Street Spotswood 3015						
65 Hope Street Spotswood 301567 Hope Street Spotswood 301541 Hudsons Road Spotswood 301543 Hudsons Road Spotswood 3015104 Hudsons Road Spotswood 3015105 Hudsons Road Spotswood 3015111 Hudsons Road Spotswood 3015112 Hudsons Road Spotswood 3015113 Hudsons Road Spotswood 3015121 Hudsons Road Spotswood 3015123 Hudsons Road Spotswood 3015124 Hudsons Road Spotswood 3015125 Hudsons Road Spotswood 3015126 Hudsons Road Spotswood 3015127 Hudsons Road Spotswood 3015127 Hudsons Road Spotswood 3015135 Hudsons Road Spotswood 3015137 Hudsons Road Spotswood 3015138 Raleigh Street Spotswood 301510 Raleigh Street Spotswood 301512 Raleigh Street Spotswood 3015	-	61 Hope Street Spotswood 3015						
67 Hope Street Spotswood 301541 Hudsons Road Spotswood 301543 Hudsons Road Spotswood 301543 Hudsons Road Spotswood 3015104 Hudsons Road Spotswood 3015105 Hudsons Road Spotswood 3015111 Hudsons Road Spotswood 3015113 Hudsons Road Spotswood 3015124 Hudsons Road Spotswood 3015125 Hudsons Road Spotswood 3015125 Hudsons Road Spotswood 3015125 Hudsons Road Spotswood 3015127 Hudsons Road Spotswood 3015128 Hudsons Road Spotswood 3015137 Hudsons Road Spotswood 3015138 Raleigh Street Spotswood 3015108 Raleigh Street Spotswood 3015128 Raleigh Street Spotswood 3015128 Raleigh Street Spotswood 3015128 Raleigh Street Spotswood 3015128 Raleigh Street Spotswood 3015		· · · ·						
67 Hope Street Spotswood 301541 Hudsons Road Spotswood 301543 Hudsons Road Spotswood 301543 Hudsons Road Spotswood 3015104 Hudsons Road Spotswood 3015105 Hudsons Road Spotswood 3015111 Hudsons Road Spotswood 3015113 Hudsons Road Spotswood 3015124 Hudsons Road Spotswood 3015125 Hudsons Road Spotswood 3015125 Hudsons Road Spotswood 3015125 Hudsons Road Spotswood 3015127 Hudsons Road Spotswood 3015128 Hudsons Road Spotswood 3015137 Hudsons Road Spotswood 3015138 Raleigh Street Spotswood 3015108 Raleigh Street Spotswood 3015128 Raleigh Street Spotswood 3015128 Raleigh Street Spotswood 3015128 Raleigh Street Spotswood 3015128 Raleigh Street Spotswood 3015		· · ·						
41 Hudsons Road Spotswood 301543 Hudsons Road Spotswood 3015104 Hudsons Road Spotswood 3015105 Hudsons Road Spotswood 3015111 Hudsons Road Spotswood 3015113 Hudsons Road Spotswood 3015121 Hudsons Road Spotswood 3015123 Hudsons Road Spotswood 3015125 Hudsons Road Spotswood 3015125 Hudsons Road Spotswood 3015127 Hudsons Road Spotswood 3015128 Hudsons Road Spotswood 3015137 Hudsons Road Spotswood 3015138 Raleigh Street Spotswood 301510 Raleigh Street Spotswood 301512 Raleigh Street Spotswood 3015		· · · · ·						
43 Hudsons Road Spotswood 3015104 Hudsons Road Spotswood 3015105 Hudsons Road Spotswood 3015111 Hudsons Road Spotswood 3015113 Hudsons Road Spotswood 3015113 Hudsons Road Spotswood 3015121 Hudsons Road Spotswood 3015123 Hudsons Road Spotswood 3015125 Hudsons Road Spotswood 3015127 Hudsons Road Spotswood 3015127 Hudsons Road Spotswood 3015128 Hudsons Road Spotswood 3015127 Hudsons Road Spotswood 3015128 Hudsons Road Spotswood 3015137 Hudsons Road Spotswood 3015138 Raleigh Street Spotswood 301510 Raleigh Street Spotswood 301512 Raleigh Street Spotswood 301512 Raleigh Street Spotswood 3015		· · ·						
104 Hudsons Road Spotswood 3015105 Hudsons Road Spotswood 3015111 Hudsons Road Spotswood 3015111 Hudsons Road Spotswood 3015113 Hudsons Road Spotswood 3015121 Hudsons Road Spotswood 3015123 Hudsons Road Spotswood 3015125 Hudsons Road Spotswood 3015127 Hudsons Road Spotswood 3015128 Hudsons Road Spotswood 3015135 Hudsons Road Spotswood 3015137 Hudsons Road Spotswood 3015138 Raleigh Street Spotswood 3015108 Raleigh Street Spotswood 3015108 Raleigh Street Spotswood 3015128 Raleigh Street Spotswood 3015128 Raleigh Street Spotswood 3015138 Raleigh Street Spotswood 3015148 Raleigh Street Spotswood 3015128 Raleigh Street Spotswood 3015128 Raleigh Street Spotswood 3015138 Raleigh Street Spotswood 3015148 Raleigh Street Spotswood 3015148 Raleigh Street Spotswood 3015148 Raleigh Street Spotswood 3015 <tr< td=""><td colspan="5">· · ·</td></tr<>		· · ·						
105 Hudsons Road Spotswood 3015111 Hudsons Road Spotswood 3015113 Hudsons Road Spotswood 3015113 Hudsons Road Spotswood 3015121 Hudsons Road Spotswood 3015123 Hudsons Road Spotswood 3015125 Hudsons Road Spotswood 3015125 Hudsons Road Spotswood 3015127 Hudsons Road Spotswood 3015128 Hudsons Road Spotswood 3015135 Hudsons Road Spotswood 3015137 Hudsons Road Spotswood 3015138 Raleigh Street Spotswood 301510 Raleigh Street Spotswood 301512 Raleigh Street Spotswood 3015								
Hudsons Road111 Hudsons Road Spotswood 3015113 Hudsons Road Spotswood 3015121 Hudsons Road Spotswood 3015123 Hudsons Road Spotswood 3015125 Hudsons Road Spotswood 3015127 Hudsons Road Spotswood 3015128 Hudsons Road Spotswood 3015135 Hudsons Road Spotswood 3015137 Hudsons Road Spotswood 301514 Raleigh Street Spotswood 301512 Raleigh Street Spotswood 3015		· · ·						
Hudsons Road113 Hudsons Road Spotswood 3015Hudsons Road121 Hudsons Road Spotswood 3015123 Hudsons Road Spotswood 3015125 Hudsons Road Spotswood 3015125 Hudsons Road Spotswood 3015127 Hudsons Road Spotswood 3015128 Hudsons Road Spotswood 3015135 Hudsons Road Spotswood 3015137 Hudsons Road Spotswood 3015137 Hudsons Road Spotswood 30156 Raleigh Street Spotswood 30158 Raleigh Street Spotswood 301510 Raleigh Street Spotswood 301512 Raleigh Street Spotswood 3015								
Hudsons Road121 Hudsons Road Spotswood 3015123 Hudsons Road Spotswood 3015125 Hudsons Road Spotswood 3015127 Hudsons Road Spotswood 3015128 Hudsons Road Spotswood 3015135 Hudsons Road Spotswood 3015137 Hudsons Road Spotswood 30156 Raleigh Street Spotswood 30158 Raleigh Street Spotswood 301510 Raleigh Street Spotswood 301512 Raleigh Street Spotswood 3015								
123 Hudsons Road Spotswood 3015125 Hudsons Road Spotswood 3015127 Hudsons Road Spotswood 3015128 Hudsons Road Spotswood 3015135 Hudsons Road Spotswood 3015137 Hudsons Road Spotswood 30156 Raleigh Street Spotswood 30158 Raleigh Street Spotswood 301510 Raleigh Street Spotswood 301512 Raleigh Street Spotswood 3015	Hudsons Road							
125 Hudsons Road Spotswood 3015127 Hudsons Road Spotswood 3015128 Hudsons Road Spotswood 3015135 Hudsons Road Spotswood 3015137 Hudsons Road Spotswood 30156 Raleigh Street Spotswood 30158 Raleigh Street Spotswood 301510 Raleigh Street Spotswood 301512 Raleigh Street Spotswood 3015								
127 Hudsons Road Spotswood 3015128 Hudsons Road Spotswood 3015135 Hudsons Road Spotswood 3015137 Hudsons Road Spotswood 30156 Raleigh Street Spotswood 30158 Raleigh Street Spotswood 301510 Raleigh Street Spotswood 301512 Raleigh Street Spotswood 3015								
128 Hudsons Road Spotswood 3015135 Hudsons Road Spotswood 3015137 Hudsons Road Spotswood 30156 Raleigh Street Spotswood 30158 Raleigh Street Spotswood 301510 Raleigh Street Spotswood 301512 Raleigh Street Spotswood 3015								
135 Hudsons Road Spotswood 3015137 Hudsons Road Spotswood 30156 Raleigh Street Spotswood 30158 Raleigh Street Spotswood 301510 Raleigh Street Spotswood 301512 Raleigh Street Spotswood 3015								
137 Hudsons Road Spotswood 30156 Raleigh Street Spotswood 30158 Raleigh Street Spotswood 301510 Raleigh Street Spotswood 301512 Raleigh Street Spotswood 3015		•						
6 Raleigh Street Spotswood 3015 8 Raleigh Street Spotswood 3015 10 Raleigh Street Spotswood 3015 12 Raleigh Street Spotswood 3015		· · ·						
8 Raleigh Street Spotswood 3015 10 Raleigh Street Spotswood 3015 12 Raleigh Street Spotswood 3015								
10 Raleigh Street Spotswood 3015 12 Raleigh Street Spotswood 3015								
12 Raleigh Street Spotswood 3015								
12 Raleigh Street Spotswood 3015								
Raleigh Street	Raleigh Street							
14 Raleigh Street Spotswood 3015								
16 Raleigh Street Spotswood 3015	-							
18 Raleigh Street Spotswood 3015		18 Raleigh Street Spotswood 3015						
20 Raleigh Street Spotswood 3015		20 Raleigh Street Spotswood 3015						
4 Reed Street Spotswood 3015		4 Reed Street Spotswood 3015						
Reed Street 6 Reed Street Spotswood 3015	Reed Street	6 Reed Street Spotswood 3015						
8 Reed Street Spotswood 3015								

	16 Reed Street Spotswood 3015					
	18 Reed Street Spotswood 3015					
	1 Robb Street Spotswood 3015					
	3 Robb Street Spotswood 3015					
	5 Robb Street Spotswood 3015					
	7 Robb Street Spotswood 3015					
Robb Street	9 Robb Street Spotswood 3015					
	10 Robb Street Spotswood 3015					
	11 Robb Street Spotswood 3015					
	12 Robb Street Spotswood 3015					
	12A Robb Street Spotswood 3015					
	13 Robb Street Spotswood 3015					
	14 Robb Street Spotswood 3015					
	15 Robb Street Spotswood 3015					
	17 Robb Street Spotswood 3015					
	19 Robb Street Spotswood 3015					
	21 Robb Street Spotswood 3015					
	35 Robert Street Spotswood 3015					
	37 Robert Street Spotswood 3015					
	39 Robert Street Spotswood 3015					
Robert Street	41 Robert Street Spotswood 3015					
Robert Street	43 Robert Street Spotswood 3015					
	45 Robert Street Spotswood 3015					
	46 Robert Street Spotswood 3015					
	47 Robert Street Spotswood 3015					
	48 Robert Street Spotswood 3015					
The Avenue	29 The Avenue Spotswood 3015					
	31 The Avenue Spotswood 3015					
HO46 AGM Factor Complex (Former)						
	1 (part) Simcock Avenue Spotswood 3015					
Simcock Avenue	21 (part) Simcock Avenue Spotswood 3015					
	8 (part) Simcock Avenue Spotswood 3015					

Proposed properties to be included in new Heritage Overlays

Heritage Overlay (HO)	Properties proposed in a new HO
HO323 War Service Home Commission P	recinct
	153 Hudsons Road Spotswood 3015
ludsons Road	154 Hudsons Road Spotswood 3015
Useda ana Da ad	155 Hudsons Road Spotswood 3015
Hudsons Road	156 Hudsons Road Spotswood 3015
	158 Hudsons Road Spotswood 3015
	160 Hudsons Road Spotswood 3015
	605 Melbourne Road Spotswood 3015
	1/605 Melbourne Road Spotswood 3015
	2/605 Melbourne Road Spotswood 3015
	607 Melbourne Road Spotswood 3015
	1/607 Melbourne Road Spotswood 3015
	2/607 Melbourne Road Spotswood 3015
	3/607 Melbourne Road Spotswood 3015
	4/607 Melbourne Road Spotswood 3015
Malhauma Daad	609 Melbourne Road Spotswood 3015
Melbourne Road	613 Melbourne Road Spotswood 3015
	615 Melbourne Road Spotswood 3015
	617 Melbourne Road Spotswood 3015
	619 Melbourne Road Spotswood 3015
	621 Melbourne Road Spotswood 3015
	623 Melbourne Road Spotswood 3015
	627 Melbourne Road Spotswood 3015
	629 Melbourne Road Spotswood 3015
	631 Melbourne Road Spotswood 3015
	25 Reed Street Spotswood 3015
	27 Reed Street Spotswood 3015
	28 Reed Street Spotswood 3015
	29 Reed Street Spotswood 3015
Reed Street	30 Reed Street Spotswood 3015
Reed Sileet	31 Reed Street Spotswood 3015
	32 Reed Street Spotswood 3015
	33 Reed Street Spotswood 3015
	34 Reed Street Spotswood 3015
	36 Reed Street Spotswood 3015
HO324 Alloa Park Estate Precinct	
	154 Hall Street Spotswood 3015
	156 Hall Street Spotswood 3015
Hall Street	158 Hall Street Spotswood 3015
	160 Hall Street Spotswood 3015
	162 Hall Street Spotswood 3015

	164 Hall Street Spotswood 3015					
	164 Hall Street Spotswood 3015					
	166 Hall Street Spotswood 3015					
	168A Hall Street Spotswood 3015					
	168B Hall Street Spotswood 3015					
	170 Hall Street Spotswood 3015					
HO325 Australian Glass Manufacturers Hou	using Heritage Precinct					
	1 Bernard Street Spotswood 3015					
	3 Bernard Street Spotswood 3015					
	5 Bernard Street Spotswood 3015					
	7 Bernard Street Spotswood 3015					
	9 Bernard Street Spotswood 3015					
Bernard Street	11 Bernard Street Spotswood 3015					
	13 Bernard Street Spotswood 3015					
	15 Bernard Street Spotswood 3015					
	15A Bernard Street Spotswood 3015					
	17 Bernard Street Spotswood 3015					
	17A Bernard Street Spotswood 3015					
	19 Bernard Street Spotswood 3015					
	21 Bernard Street Spotswood 3015					
Craig Street	36 Craig Street Spotswood 3015					
	2 Robb Street Spotswood 3015					
	4 Robb Street Spotswood 3015					
	18 Robb Street Spotswood 3015					
	20 Robb Street Spotswood 3015					
Robb Street	20A Robb Street Spotswood 3015					
	22 Robb Street Spotswood 3015					
	22A Robb Street Spotswood 3015					
	24 Robb Street Spotswood 3015					
	26 Robb Street Spotswood 3015					
HO326 Spotswood State School						
Melbourne Road	598 Melbourne Road Spotswood 3015					
HO327 87-89 Hudsons Road						
	87 Hudsons Road Spotswood 3015					
Hudsons Road	1/87 Hudsons Road Spotswood 3015					
	89 Hudsons Road Spotswood 3015					
HO328 Baco Food Products Factory						
Craig Street	121-129 Craig Street Spotswood 3015					

Proposed properties to be removed from Heritage Overlays

Heritage Overlay (HO)	Properties proposed for removal from HO
HO30 Spotswood Residential Heritage	24 George Street Spotswood 3015
Precinct	26 George Street Spotswood 3015
	28 George Street Spotswood 3015
HO46 AGM Factor Complex (Former)	1 (part), 8 (part), 21 (part) and 71 (part) Simcock Avenue Spotswood due to buildings demolished and to reflect correct building extent
HO153 Hugh Lennon Agricultural Implement Works (part)	71 (part) Simcock Avenue, Spotswood

----- SCHEDULE TO CLAUSE 43.01 HERITAGE OVERLAY

1.0 Applicati

Application requirements

24/02/2022 C131hbay

The following application requirements apply to an application for a permit under Clause 43.01, in addition to those specified in Clause 43.01 and elsewhere in the scheme and must accompany an application, as appropriate, to the satisfaction of the responsible authority:

- A report explaining the proposal and how it addresses Clause 15.03-1.
- A report explaining how the proposal responds to the relevant sections of the *Hobsons Bay Heritage Study* (Hobsons Bay City Council, 2017), the *Guidelines for Infill Development in Heritage Areas in Hobsons Bay* (Helen Lardner Conservation & Design, June 2006) and the *Guidelines for Alterations and Additions to Dwellings in Heritage Areas in Hobsons Bay* (Helen Lardner Conservation & Design, June 2006).

2.0 Heritage places

Proposed C137hbay The requirements of this overlay apply to both the heritage place and its associated land.

PS map ref	Heritage place	External paint controls apply?	Internal alteration controls apply?	Tree controls apply?	Solar energy system controls apply?	Outbuildings or fences not exempt under Clause 43.01-4	on the Victorian	Prohibited uses permitted?	Aboriginal heritage place?
	Heritage Precincts listed alphabetically by name of precinct note - precincts generally contain a mix of contributory and non-contributory buildings – refer to Citation in Hobsons Bay Heritage Study for details.								
HO1	Cecil Street Heritage Precinct Cecil Street, Williamstown Heritage design guidelines: Government Survey Heritage Precinct Heritage Design Guidelines 2020	Yes	No	Yes street trees only	Yes	No	No	No	No
HO2	Cox's Garden Heritage Precinct	Yes	No	No	Yes	No	No	No	No

PS map ref	Heritage place	External paint controls apply?	alteration	Tree controls apply?	Solar energy system controls apply?	Outbuildings or fences not exempt under Clause 43.01-4	on the Victorian	Prohibited uses permitted?	Aboriginal heritage place?
	Cox's Garden, Williamstown								
	Heritage design guidelines:								
	Cox's Garden Heritage Precinct Heritage Design Guidelines 2020								
HO3	Dover Road and John Street Heritage Precinct	No	No	No	Yes	No	No	No	No
	33-35 and 36-44 Dover Road and 3-37 and 4-32 John Street, Williamstown								
	Heritage design guidelines:								
	Private Survey Heritage Precinct Heritage Design Guidelines 2020								
HO4	Electra Street Heritage Precinct	Yes	No	Yes	Yes	No	No	No	No
	Electra Street, Williamstown			street trees only					
	Heritage design guidelines:								
	Government Survey Heritage Precinct Heritage Design Guidelines 2020								
HO5	Esplanade Foreshore Heritage Precinct	No	No	Yes	Yes	Yes	No	No	No
	Esplanade, Williamstown								
	Heritage design guidelines:								
	Government Survey Heritage Precinct Heritage Design Guidelines 2020								
HO6	Esplanade Residential Heritage Precinct	No	No	No	Yes	No	No	No	No
	4-20 Esplanade, Williamstown								
	Heritage design guidelines:								

PS map ref	Heritage place	External paint controls apply?	Internal alteration controls apply?	Tree controls apply?	Solar energy system controls apply?	Outbuildings or fences not exempt under Clause 43.01-4	on the Victorian	Prohibited uses permitted?	Aboriginal heritage place?
	Government Survey Heritage Precinct Heritage Design Guidelines 2020								
HO7	Ferguson Street Civic and Commercial Heritage Precinct	No	No	No	Yes	No	No	No	No
	Ferguson Street (part), Williamstown								
	Heritage design guidelines:								
	Ferguson Street Civic and Commercial Heritage Precinct Heritage Design Guidelines 2020								
HO8	Government Survey Heritage Precinct	No	No	No	Yes	No	No	No	No
	Aitken Street, Ann Street, Cecil Street, Charles Street, Cole Street, Council Lane, Cropper Place, Electra Street, Esplanade, Ferguson Street, Giffard Street, Hamner Street, Illawarra Street, Jackson Street, Kanowna Street, Lyons Street, Melbourne Road, Morris Street, Nancy Court, Nelson Place, Osborne Street, Panama Street, Parker Street, Parramatta Street, Pasco Street, Perry Street, Railway Crescent, Railway Place, Railway Terrace, Rosseau Street, Smith Street, Thompson Street, Twyford Street, Verdon Street, Vulcan Grove and associated minor streets and lanes, Williamstown								
	Incorporated plan:								
	Point Gellibrand Coastal Park Master Plan – Revised July 2003								
	Heritage design guidelines:								
	Government Survey Heritage Precinct Heritage Design Guidelines 2020								

PS map ref	Heritage place	External paint controls apply?	alteration	Tree controls apply?	Solar energy system controls apply?	Outbuildings or fences not exempt under Clause 43.01-4	on the Victorian	Prohibited uses permitted?	Aboriginal heritage place?
	There is no HO9								
HO10	Grindlay's Estate Heritage Precinct	No	No	No	Yes	No	No	No	No
	Brown Street, Collingwood Road (part), Douglas Parade (part), Elgin Street, Grindlay Street, Home Road (part), Irving Street, North Road (part), Rupert Street and Tait Street (part), Newport								
	Heritage design guidelines:								
	Newport and Spotswood Residential Heritage Precincts Heritage Design Guidelines 2020								
HO11	Halls Farm Heritage Precinct	No	No	No	Yes	No	No	No	No
	2-52 Collingwood Road, 2-40 Tait Street, 313-353, Douglas Parade, Elphin Street, Farm Street, 48-112 Hall Street, 69-101 High Street, 14-66 and 23-81 Home Road and River Street, Newport								
	Heritage design guidelines:								
	Newport and Spotswood Residential Heritage Precincts Heritage Design Guidelines 2020								
HO12	Hanmer Street Heritage Precinct	Yes	No	Yes	Yes	No	No	No	No
	Hanmer Street, Williamstown			street					
	Heritage design guidelines:			trees only					
	Government Survey Heritage Precinct Heritage Design Guidelines 2020			5,					
HO13	Hannan's Farm Heritage Precinct	No	No	No	Yes	No	No	No	No

PS map ref	Heritage place	External paint controls apply?	alteration	Tree controls apply?	Solar energy system controls apply?	Outbuildings or fences not exempt under Clause 43.01-4		Prohibited uses permitted?	Aboriginal heritage place?
	Castle Street, Collins Street, Esplanade (part), Gellibrand Street (part), Hannan Street, Knight Street, Osborne Street, (part), Swanson Street and Winifred Street in Williamstown Heritage design guidelines:								
	Hannan's Farm (Ramsgate Estate) and Williamstown Beach Heritage Precincts Heritage Design Guidelines 2020								
HO14	Hobsons Bay Railways Heritage Precinct Land, buildings, landscaping and infrastructure associated with the Melbourne-Williamstown and Melbourne-Geelong railways	No	No	No	Yes	No	No	No	No
HO15	 Housing Commission of Victoria - Champion Road Estate Heritage Precinct Cerberus Crescent, 63-89 Champion Road, Edina Street, Gem Street, and 2-44 Park Crescent, North Williamstown Heritage design guidelines: Housing Commission of Victoria Estates Heritage Precincts Heritage Design Guidelines 2020 	No	No	Yes street trees only	Yes	No	No	No	No
HO16	 Housing Commission of Victoria - West Newport Estate Heritage Precinct 16-32 Challis Street, 102-104, 124 and 103-117 Champion Road, 11-29 (south side) Croker Street, 2-28 Fowler Crescent, 134-154 Market Street and 21-23 Melrose Street, Newport. Heritage design guidelines: 	No	No	No	Yes	Yes	No	No	No

PS map ref	Heritage place	External paint controls apply?	Internal alteration controls apply?	Tree controls apply?	Solar energy system controls apply?	Outbuildings or fences not exempt under Clause 43.01-4	on the Victorian	Prohibited uses permitted?	Aboriginal heritage place?
	Housing Commission of Victoria Estates Heritage Precincts Heritage Design Guidelines 2020								
HO17	James Street Heritage Precinct 1-22 James Street, Williamstown Heritage design guidelines: Private Survey Heritage Precinct Heritage Design Guidelines 2020	No	No	No	Yes	No	No	No	No
HO18	Lenore Crescent Heritage Precinct Lenore Crescent, Williamstown Heritage design guidelines: Private Survey Heritage Precinct Heritage Design Guidelines 2020	No	No	Yes street trees only	Yes	No	No	No	No
HO19	 Macquarie Street Heritage Precinct 1-19 and 4-18 Macquarie Street and 80-92 Stevedore Street, Williamstown Heritage design guidelines: Private Survey Heritage Precinct Heritage Design Guidelines 2020 	No	No	No	Yes	No	No	No	No
HO20	 Melbourne Road Commercial Heritage Precinct 314-344 Melbourne Road and 35 Davies Street, Williamstown Heritage design guidelines: Newport Civic and Commercial Heritage Precinct Heritage Design Guidelines 2020 	No	No	No	Yes	No	No	No	No

PS map ref	Heritage place	External paint controls apply?	alteration	Tree controls apply?	Solar energy system controls apply?	Outbuildings or fences not exempt under Clause 43.01-4	on the Victorian	Prohibited uses permitted?	Aboriginal heritage place?
	Private Survey Heritage Precinct Heritage Design Guidelines 2020								
HO21	Nelson Place Heritage Precinct	Yes	No	Yes	Yes	No	No	No	No
	1-3 Cole Street, 125-233 Nelson Place and 1 Parker Street, Williamstown			street trees only					
	Heritage design guidelines:			,					
	Government Survey Heritage Precinct Heritage Design								
	Guidelines 2020								
	Nelson Place Heritage Precinct Heritage Design Guidelines 2020								
HO22	Newport Civic and Commercial Heritage Precinct	No	No	No	Yes	No	No	No	No
	Hall Street (part), Mason Street (part) and Melbourne Road (part), 1 Walker Street, Newport								
	Heritage design guidelines:								
	Newport and Spotswood Residential Heritage Precincts Heritage Design Guidelines 2020								
	Newport Civic and Commercial Heritage Precinct Heritage Design Guidelines 2020								
HO23	Newport Estate Residential Heritage Precinct	No	No	No	Yes	No	No	No	No
	Agg Street , 15-17 Elizabeth Street, 81-93 Mason Street, 21-37 Mirls Street, 9 and 20-24 Newcastle Street, 4-14 and 1-15 Oxford Street, 5-13 Ross Street, 30-56 and 31-57 Schutt Street, 35-79 and 36-82 Speight Street, 1-23 Steele Street and 19-23 and 24-30 Walker Street, Newport								
	Heritage design guidelines:								

PS map ref	Heritage place Newport and Spotswood Residential Heritage Precincts Heritage Design Guidelines 2020	External paint controls apply?	Internal alteration controls apply?	Tree controls apply?	Solar energy system controls apply?	Outbuildings or fences not exempt under Clause 43.01-4	on the Victorian	Prohibited uses permitted?	Aboriginal heritage place?
HO24	Pasco Street Heritage Precinct	Yes	No	Yes	Yes	No	No	No	No
	Pasco Street, Williamstown			street					
	Heritage design guidelines:			trees only					
	Government Survey Heritage Precinct Heritage Design Guidelines 2020			Only					
HO25	Point Gellibrand Heritage Precinct	No	No	Yes	Yes	No	No	No	Yes
	Point Gellibrand Foreshore Area, Williamstown								
	Incorporated plan:								
	Point Gellibrand Coastal Park Master Plan - Revised July 2003								
	Heritage design guidelines:								
	Government Survey Heritage Precinct Heritage Design Guidelines 2020								
HO26	Power Street Heritage Precinct	No	No	Yes	Yes	No	No	No	No
	Power Street, Williamstown			street					
	Heritage design guidelines:			trees only					
	Private Survey Heritage Precinct Heritage Design Guidelines 2020								
HO27	Private Survey Heritage Precinct	No	No	No	Yes	No	No	No	No
	Albert Street, Alfred Place, Alma Terrace, Bath Place, Blucher Terrace. Braw Street, Bronte Court, Bunbury Street, Chandler Street, Clark Street, Clough Street,								

PS map ref	Heritage place	External paint controls apply?	Internal alteration controls apply?	Tree controls apply?	Solar energy system controls apply?	Outbuildings or fences not exempt under Clause 43.01-4	on the Victorian	Prohibited uses permitted?	Aboriginal heritage place?
	College Street, Courtis Street, Cox's Garden, Crawford Street, Dalgarno Street, Davies Street, Douch Street, Douglas Parade (part), Dover Road, Dowman Street, Effingham Road, Eliza Street, Federal Street, Ferguson Street, Franklin Street, Freyer Street, Goss Terrace, Haslam Street, Hastings Road, Henry Street, Holland Court, Hosking Street, Hotham Street, James Street, Jobson Street, John Street, Latrobe Street, Lenore Crescent, Maclean Street, Macquarie Street, Mariner Street, Melbourne Road (part), Morris Lane, Napier Street, North Road (part), Oakbank Street, Paine Street, Pearson Street, Peel Street, Pentland Street, Power Street, Princes Street, Queen Street, Rennie Street, Richard Street, Roches Terrace, Rosny Place, Russell Place, Ryans Lane, Stanley Street, Station Road, Stevedore Street, Waltham Street, Waterloo Street, Wellington Street, White Street, Wilkins Street, Yarra Street and related minor streets and lanes in Newport or Williamstown Heritage design guidelines: Private Survey Heritage Precinct Heritage Design Guidelines 2020								
HO28	Railway Crescent Heritage Precinct	Yes	No	No	Yes	No	No	No	No
	Railway Crescent, Williamstown Heritage design guidelines:								
	Government Survey Heritage Precinct Heritage Design								
	Guidelines 2020								

PS map ref	Heritage place	External paint controls apply?	Internal alteration controls apply?	Tree controls apply?	Solar energy system controls apply?	Outbuildings or fences not exempt under Clause 43.01-4	on the Victorian	Prohibited uses permitted?	Aboriginal heritage place?
	Hannan's Farm (Ramsgate Estate) and Williamstown Beach Heritage Precincts Heritage Design Guidelines 2020								
HO29	Solomit or Straw Houses Heritage Precinct	Yes	No	No	Yes	No	No	No	No
	169-175 Maidstone Street, Altona								
HO30	Spotswood Residential Heritage Precinct	No	No	Yes,	Yes	No	No	No	No
	Bolton Street (part), Craig Street (part), Forrest Street (part), George Street (part), Hope Street (part), Hudsons Road (part), McLister Street (part), Raleigh Street (part), Reed Street (part), Robb Street (part), Robert Street (part) and The Avenue (part) in Spotswood			street trees only					
	Statement of Significance:								
	Spotswood Residential Heritage Precinct (HO30) Statement of Significance, September 2023								
	Heritage design guidelines:								
	Newport and Spotswood Residential Heritage Precincts Heritage Design Guidelines 2020								
HO31	The Strand Heritage Precinct	No	No	No	Yes	No	No	No	No
	The Strand, Williamstown and Newport								
	Heritage design guidelines:								
	Private Survey Heritage Precinct Heritage Design Guidelines 2020								
HO32	Verdon Street Heritage Precinct Verdon Street, Williamstown	Yes	No	Yes	Yes	No	No	No	No

PS map ref	Heritage place	External paint controls apply?	Internal alteration controls apply?	Tree controls apply?	Solar energy system controls apply?	Outbuildings or fences not exempt under Clause 43.01-4	on the Victorian	Prohibited uses permitted?	Aboriginal heritage place?
	Heritage design guidelines:								
	Government Survey Heritage Precinct Heritage Design Guidelines 2020								
HO33	Victoria Street Heritage Precinct	Yes	No	Yes	Yes	No	No	No	No
	Victoria Street, Williamstown								
	Heritage design guidelines:								
	Hannan's Farm (Ramsgate Estate) and Williamstown Beach Heritage Precincts Heritage Design Guidelines 2020								
HO34	Williamstown Beach Heritage Precinct	No	No	No	Yes	No	No	No	No
	Esplanade (part), Forster Street, Garden Street, Gellibrand Street (part), Giffard Street (part), Langford Street, Laverton Street, Little Osborne, Osborne Street (part), Railway Crescent (part) and Stewart Streets, Williamstown								
	Heritage design guidelines:								
	Hannan's Farm (Ramsgate Estate) and Williamstown Beach Heritage Precincts Heritage Design Guidelines 2020								
	Heritage Places				Yes				
	sorted alphabetically by street name								
HO35	Port Phillip Stevedore Club Hall (former)	No	No	No	Yes	No	No	No	No
	25 Aitken Street, Williamstown								
	Heritage design guidelines:								

PS map ref	Heritage place	External paint controls apply?	Internal alteration controls apply?	Tree controls apply?	Solar energy system controls apply?	Outbuildings or fences not exempt under Clause 43.01-4	on the Victorian	Prohibited uses permitted?	Aboriginal heritage place?
	Government Survey Heritage Precinct Heritage Design Guidelines 2020								
HO37	'Heathville'	No	No	No	Yes	No	No	No	No
	171 Aitken Street, Williamstown								
	Heritage design guidelines:								
	Government Survey Heritage Precinct Heritage Design Guidelines 2020								
HO38	Washingtonia Palm and Cotton Palm Trees	No	No	Yes	Yes	No	No	No	No
	rear of 7 Albert Street, Williamstown								
	Heritage design guidelines:								
	Private Survey Heritage Precinct Heritage Design Guidelines 2020								
HO39	Bluestone House	No	No	Yes	Yes	No	No	No	No
	25 Albert Street, Williamstown								
	Heritage design guidelines:								
	Private Survey Heritage Precinct Heritage Design Guidelines 2020								
HO40	House	No	No	No	Yes	No	No	No	No
	7 Alfred Place, Williamstown								
	Heritage design guidelines:								
	Private Survey Heritage Precinct Heritage Design Guidelines 2020								
HO41	Stone Pitched Road or Paved Yard	No	No	No	Yes	No	No	No	No

PS map ref	Heritage place	External paint controls apply?	alteration	Tree controls apply?	Solar energy system controls apply?	Outbuildings or fences not exempt under Clause 43.01-4	on the Victorian	Prohibited uses permitted?	Aboriginal heritage place?
	Altona Road, Altona								
HO42	'The Pines' Scout Camp	Yes	No	Yes	Yes	No	No	No	No
	Altona Road, Altona								
HO43	Telegraph Hotel (former)	No	No	No	Yes	No	No	No	No
	17 Ann Street, Williamstown								
	Heritage design guidelines:								
	Government Survey Heritage Precinct Heritage Design Guidelines 2020								
HO44	TimeBallTower (also known as Former Point Gellibrand Lighthouse) –	-	-	-	Yes	-	Yes Ref No	No	No
	6-18 Battery Road, Williamstown						H1649		
	Heritage design guidelines:								
	Government Survey Heritage Precinct Heritage Design Guidelines 2020								
HO45	AltonaPrimary School No. 3923 Complex and Trees (poplars and sugar gums)	No	No	Yes	Yes	No	No	No	No
	109 Blyth Street, Altona								
HO46	AGM Factory Complex (former)	No	No	No	Yes	No	No	Yes	No
	1(part), 8 (part) and 21 (part) Simcock Avenue, Spotswood								
	Statement of Significance:								
	AGM Factory Complex (Former) (HO46) Statement of Significance, September 2023								

PS map ref	Heritage place	External paint controls apply?	alteration	Tree controls apply?	Solar energy system controls apply?	Outbuildings or fences not exempt under Clause 43.01-4	on the Victorian	Prohibited uses permitted?	Aboriginal heritage place?
HO47	Shell Oil Complex	No	No	No	Yes	No	No	No	No
	39-81 Burleigh Street and Drake Street, Newport								
HO48	Six Riveted Oil Tanks (Part Shell Oil Complex)	No	No	No	Yes	No	No	No	No
	Burleigh Street, Spotswood								
HO49	Commonwealth Oil Refinery Company Tank Farm – NP6 and NP7 storage tanks	No	No	No	Yes	No	No	No	No
	39-81 Burleigh Street, Spotswood								
HO50	House	Yes	No	No	Yes	No	No	No	No
	25 Cecil Street, Williamstown								
	Heritage design guidelines:								
	Government Survey Heritage Precinct Heritage Design Guidelines 2020								
HO51	Victorian Duplex – 'Flynn House'	Yes	No	No	Yes	No	No	No	No
	31-33 Cecil Street, Williamstown								
	Heritage design guidelines:								
	Government Survey Heritage Precinct Heritage Design Guidelines 2020								
HO52	Victorian Duplex	Yes	No	No	Yes	No	No	No	No
	35-37 Cecil Street, Williamstown								
	Heritage design guidelines:								
	Government Survey Heritage Precinct Heritage Design Guidelines 2020								

PS map ref	Heritage place	External paint controls apply?	alteration	Tree controls apply?	Solar energy system controls apply?	Outbuildings or fences not exempt under Clause 43.01-4	on the Victorian	Prohibited uses permitted?	Aboriginal heritage place?
HO53	Stags Head Hotel	Yes	No	No	Yes	No	No	No	No
	39 Cecil Street, Williamstown								
	Heritage design guidelines:								
	Government Survey Heritage Precinct Heritage Design Guidelines 2020								
HO54	House	Yes	No	No	Yes	No	No	No	No
	43 Cecil Street, Williamstown								
	Heritage design guidelines:								
	Government Survey Heritage Precinct Heritage Design Guidelines 2020								
HO55	House	Yes	No	No	Yes	No	No	No	No
	53 Cecil Street, Williamstown								
	Heritage design guidelines:								
	Government Survey Heritage Precinct Heritage Design Guidelines 2020								
HO56	House	Yes	No	No	Yes	No	No	No	No
	55 Cecil Street, Williamstown								
	Heritage design guidelines:								
	Government Survey Heritage Precinct Heritage Design Guidelines 2020								
HO57	GeorgeHotel (former)	Yes	No	No	Yes	No	No	No	No
	82 Cecil Street, Williamstown								
	Heritage design guidelines:								

PS map ref	Heritage place	External paint controls apply?	Internal alteration controls apply?	Tree controls apply?	Solar energy system controls apply?	Outbuildings or fences not exempt under Clause 43.01-4	on the Victorian	Prohibited uses permitted?	Aboriginal heritage place?
	Government Survey Heritage Precinct Heritage Design Guidelines 2020								
HO58	St Andrews Presbyterian Church Complex	Yes	Yes	No	Yes	No	No	No	No
	85-89 Cecil Street, Williamstown								
	Heritage design guidelines:								
	Government Survey Heritage Precinct Heritage Design Guidelines 2020								
HO59	Robertson Reserve Dutch Elms (former Market Reserve)	No	No	Yes	Yes	No	No	No	No
	105 Cecil Street, Williamstown								
	Heritage design guidelines:								
	Government Survey Heritage Precinct Heritage Design Guidelines 2020								
HO60	Williamstown Primary School No.1183	-	-	-	Yes	-	Yes	No	No
	111-119 Cecil Street, Williamstown						Ref No		
	Heritage design guidelines:						H1639		
	Government Survey Heritage Precinct Heritage Design Guidelines 2020								
HO61	St Mary's Roman Catholic Church Complex	Yes	Yes	No	Yes	No	No	No	No
	116 Cecil Street, Williamstown								
	Heritage design guidelines:								
	Government Survey Heritage Precinct Heritage Design Guidelines 2020								

PS map ref	Heritage place	External paint controls apply?	Internal alteration controls apply?	Tree controls apply?	Solar energy system controls apply?	Outbuildings or fences not exempt under Clause 43.01-4	on the Victorian	Prohibited uses permitted?	Aboriginal heritage place?
HO62	Morgan's Houses	Yes	No	No	Yes	No	No	No	No
	135-137 Cecil Street, Williamstown								
	Heritage design guidelines:								
	Government Survey Heritage Precinct Heritage Design Guidelines 2020								
HO63	House	Yes	No	No	Yes	No	No	No	No
	160 Cecil Street, Williamstown								
	Heritage design guidelines:								
	Government Survey Heritage Precinct Heritage Design Guidelines 2020								
HO64	House	Yes	No	No	Yes	No	No	No	No
	185 Cecil Street, Williamstown								
	Heritage design guidelines:								
	Government Survey Heritage Precinct Heritage Design Guidelines 2020								
HO65	Newport Railway Workshops (former)	-	-	-	Yes	-	Yes	No	No
	2-78 Champion Road, Newport						Ref No H1000		
HO66	Quarryman's House - 'Clifton'	No	No	No	Yes	No	No	Yes	No
	13 Champion Road, Williamstown North								
HO67	Newport Railway Workshops Manager's Residence (former)	-	-	-	Yes	-	Yes Ref No	No	No
	57 Champion Road, Williamstown North						H1839		

PS map ref	Heritage place	External paint controls apply?	alteration	Tree controls apply?	Solar energy system controls apply?	Outbuildings or fences not exempt under Clause 43.01-4	on the Victorian	Prohibited uses permitted?	Aboriginal heritage place?
HO68	Newport Railway Workshops Deputy Manager's Residence (former)	-	-	-	Yes	-	Yes Ref No	No	No
	59 Champion Road and 1C Park Crescent, Williamstown North						H1840		
HO69	Williamstown Cemetery	-	-	-	Yes	-	Yes	No	No
	89 Champion Road, Williamstown North						Ref No H1837		
HO70	Altona Civic Offices Council Chambers (former)	Yes	Yes	No	Yes	No	No	No	No
	115 Civic Parade, Altona								
H071	House and Garden	No	No	Yes	Yes	No	No	Yes	No
	176 Civic Parade, Altona								
HO72	House	No	No	No	Yes	No	No	No	No
	24 Clark Street, Williamstown								
	Heritage design guidelines:								
	Private Survey Heritage Precinct Heritage Design Guidelines 2020								
HO73	Steam Packet Hotel	No	No	No	Yes	No	No	No	No
	13 Cole Street, Williamstown								
	Heritage design guidelines:								
	Government Survey Heritage Precinct Heritage Design Guidelines 2020								
HO74	House	No	No	No	Yes	No	No	No	No
	52 Cole Street, Williamstown								

PS map ref	Heritage place	External paint controls apply?	alteration	Tree controls apply?	Solar energy system controls apply?	Outbuildings or fences not exempt under Clause 43.01-4		Prohibited uses permitted?	Aboriginal heritage place?
	Heritage design guidelines:								
	Government Survey Heritage Precinct Heritage Design Guidelines 2020								
HO75	Row Houses	No	No	No	Yes	No	No	No	No
	73-75 Cole Street, Williamstown								
	Heritage design guidelines:								
	Government Survey Heritage Precinct Heritage Design Guidelines 2020								
HO76	Caledonian Inn (former)	No	No	No	Yes	No	No	No	No
	77 Cole Street, Williamstown								
	Heritage design guidelines:								
	Government Survey Heritage Precinct Heritage Design Guidelines 2020								
H077	Cox's Garden Cottage	-	-	-	Yes	-	Yes	No	No
	11 Cox's Garden, Williamstown						Ref No		
	Heritage design guidelines:						H487		
	Cox's Garden Heritage Precinct Heritage Design Guidelines 2020								
	Private Survey Heritage Precinct Heritage Design Guidelines 2020								
HO78	St. Helliers	-	-	-	Yes	-	Yes	No	No
	12 Cox's Garden, Williamstown						Ref No		
	Heritage design guidelines:						H560		

PS map ref	Heritage place	External paint controls apply?	alteration	Tree controls apply?	Solar energy system controls apply?	Outbuildings or fences not exempt under Clause 43.01-4	on the Victorian	Prohibited uses permitted?	Aboriginal heritage place?
	Cox's Garden Heritage Precinct Heritage Design Guidelines 2020								
	Private Survey Heritage Precinct Heritage Design Guidelines 2020								
HO79	Terrace Row	No	No	No	Yes	No	No	No	No
	10-16 Davies Street, Newport								
	Heritage design guidelines:								
	Private Survey Heritage Precinct Heritage Design Guidelines 2020								
HO80	United Friendly Society (UFS) Dispensary (former)	No	No	No	Yes	No	No	No	No
	35 Davies Street, Newport								
	Heritage design guidelines:								
	Newport Civic and Commercial Heritage Precinct Heritage Design Guidelines 2020								
HO81	Newport Power Station Gatehouse (former) and Canary Island Palms	No	No	Yes	Yes	No	No	Yes	No
	Douglas Parade, Newport								
HO82	MMBW Spotswood Pumping Station (also known as Sewerage Pumping Station and Scienceworks)	-	-	-	Yes	-	Yes	No	No
	2 Booker Street, Spotswood						Ref No H1555		
HO83	Nelson Bros Funeral Parlour Complex (former)	No	No	No	Yes	No	No	No	No
	37-43 Douglas Parade, Williamstown								
	Heritage design guidelines:								

PS map ref	Heritage place	External paint controls apply?	Internal alteration controls apply?	Tree controls apply?	Solar energy system controls apply?	Outbuildings or fences not exempt under Clause 43.01-4	on the Victorian	Prohibited uses permitted?	Aboriginal heritage place?
	Private Survey Heritage Precinct Heritage Design Guidelines 2020								
HO84	Victoria Inn	Yes	No	No	Yes	No	No	No	No
	65 Douglas Parade, Williamstown								
	Heritage design guidelines:								
	Private Survey Heritage Precinct Heritage Design Guidelines 2020								
HO85	Terrace	No	No	No	Yes	No	No	No	No
	95-99 Douglas Parade, Williamstown								
	Heritage design guidelines:								
	Private Survey Heritage Precinct Heritage Design Guidelines 2020								
HO86	Shops and Residence (former)	No	No	No	Yes	No	No	No	No
	121-123 Douglas Parade, Williamstown								
	Heritage design guidelines:								
	Private Survey Heritage Precinct Heritage Design Guidelines 2020								
HO87	Prince Albert Hotel	-	-	-	Yes	-	Yes	No	No
	147-149 Douglas Parade, Williamstown						Ref No		
	Heritage design guidelines:						H1793		
	Private Survey Heritage Precinct Heritage Design Guidelines 2020								
HO88	House	No	No	No	Yes	No	No	No	No

PS map ref	Heritage place	External paint controls apply?	alteration	Tree controls apply?	Solar energy system controls apply?	Outbuildings or fences not exempt under Clause 43.01-4	on the Victorian	Prohibited uses permitted?	Aboriginal heritage place?
	199 Douglas Parade, Newport								
	Heritage design guidelines:								
	Private Survey Heritage Precinct Heritage Design Guidelines 2020								
HO89	BP Australia Complex and Canary Island Palm Tree	No	No	Yes	Yes	No	No	Yes	No
	431 Douglas Parade, Spotswood								
HO90	'Waverley'	No	No	No	Yes	No	No	No	No
	116 Dover Road, Newport								
	Heritage design guidelines:								
	Private Survey Heritage Precinct Heritage Design Guidelines 2020								
HO91	House	No	No	No	Yes	No	No	No	No
	118 Dover Road, Newport								
	Heritage design guidelines:								
	Private Survey Heritage Precinct Heritage Design Guidelines 2020								
	There is no HO92								
HO93	Morning Star Hotel	Yes	No	No	Yes	No	No	No	No
	3 Electra Street, Williamstown								
	Heritage design guidelines:								
	Government Survey Heritage Precinct Heritage Design Guidelines 2020								

HOBSONS BAY PLANNING SCHEME

PS map ref	Heritage place	External paint controls apply?	Internal alteration controls apply?	Tree controls apply?	Solar energy system controls apply?	Outbuildings or fences not exempt under Clause 43.01-4	on the Victorian	Prohibited uses permitted?	Aboriginal heritage place?
HO94	Williamstown Mechanics Institute Complex	Yes	Yes	No	Yes	No	No	No	No
	9-17 Electra Street, Williamstown								
	Heritage design guidelines:								
	Government Survey Heritage Precinct Heritage Design Guidelines 2020								
HO95	House	Yes	No	No	Yes	No	No	No	No
	12 Electra Street, Williamstown								
	Heritage design guidelines:								
	Government Survey Heritage Precinct Heritage Design Guidelines 2020								
HO96	Excelsior Lodge of Industry Masonic Temple	Yes	Yes	No	Yes	No	No	No	No
	21-25 Electra Street, Williamstown								
	Heritage design guidelines:								
	Government Survey Heritage Precinct Heritage Design Guidelines 2020								
HO97	House	Yes	No	No	Yes	No	No	No	No
	22 Electra Street, Williamstown								
	Heritage design guidelines:								
	Government Survey Heritage Precinct Heritage Design Guidelines 2020								
HO98	Wesleyan Methodist Manse and Kindergarten (former)	Yes	Yes	No	Yes	No	No	No	No
	34 Electra Street, Williamstown								
	Heritage design guidelines:								

PS map ref	Heritage place	External paint controls apply?	alteration	Tree controls apply?	Solar energy system controls apply?	Outbuildings or fences not exempt under Clause 43.01-4	on the Victorian	Prohibited uses permitted?	Aboriginal heritage place?
	Government Survey Heritage Precinct Heritage Design Guidelines 2020								
HO99	Wesleyan Methodist Church (former) 36 Electra Street, Williamstown Heritage design guidelines: Government Survey Heritage Precinct Heritage Design Guidelines 2020	Yes	Yes	No	Yes	No	No	No	No
HO100	 House 54 Electra Street, Williamstown Heritage design guidelines: Government Survey Heritage Precinct Heritage Design Guidelines 2020 	Yes	No	No	Yes	No	No	No	No
HO101	 House 62 Electra Street, Williamstown Heritage design guidelines: Government Survey Heritage Precinct Heritage Design Guidelines 2020 	Yes	No	No	Yes	No	No	No	No
HO102	 House and Black Achan (Pippin) Pear Tree 64 Electra Street, Williamstown Heritage design guidelines: Government Survey Heritage Precinct Heritage Design Guidelines 2020 	Yes	No	Yes	Yes	No	No	No	No
HO103	House	Yes	No	No	Yes	No	No	No	No

PS map ref	Heritage place	External paint controls apply?	alteration	Tree controls apply?	Solar energy system controls apply?	Outbuildings or fences not exempt under Clause 43.01-4	on the Victorian	Prohibited uses permitted?	Aboriginal heritage place?
	65 Electra Street, Williamstown								
	Heritage design guidelines:								
	Government Survey Heritage Precinct Heritage Design Guidelines 2020								
HO104	Quarryman's House	No	No	No	Yes	No	No	No	No
	15 Elizabeth Street, Newport								
	Heritage design guidelines:								
	Newport and Spotswood Residential Heritage Precincts Heritage Design Guidelines 2020								
HO105	Quarryman's House	No	No	No	Yes	No	No	No	No
	17 Elizabeth Street, Newport								
	Heritage design guidelines:								
	Newport and Spotswood Residential Heritage Precincts Heritage Design Guidelines 2020								
HO106	Williamstown Dressing Pavilion (former)	-	-	-	Yes	-	Yes	No	No
	26 Esplanade, Williamstown						Ref No		
	Heritage design guidelines:						H927		
	Government Survey Heritage Precinct Heritage Design Guidelines 2020								
HO107	House and Fence	No	No	No	Yes	Yes	No	No	No
	11 Esplanade, Williamstown								
	Heritage design guidelines:								

PS map ref	Heritage place	External paint controls apply?	alteration	Tree controls apply?	Solar energy system controls apply?	Outbuildings or fences not exempt under Clause 43.01-4	on the Victorian	Prohibited uses permitted?	Aboriginal heritage place?
	Government Survey Heritage Precinct Heritage Design Guidelines 2020								
HO108	Attached Houses	No	No	No	Yes	No	No	No	No
	12-13 Esplanade, Williamstown								
	Heritage design guidelines:								
	Government Survey Heritage Precinct Heritage Design Guidelines 2020								
HO109	'Ellersie'	No	No	No	Yes	No	No	No	No
	14 Esplanade, Williamstown								
	Heritage design guidelines:								
	Government Survey Heritage Precinct Heritage Design Guidelines 2020								
HO110	Sisters of St. Joseph Convent	No	No	No	Yes	No	No	No	No
	16 Esplanade, Williamstown								
	Heritage design guidelines:								
	Government Survey Heritage Precinct Heritage Design Guidelines 2020								
HO111	House	No	No	No	Yes	No	No	No	No
	18 Esplanade, Williamstown								
	Heritage design guidelines:								
	Government Survey Heritage Precinct Heritage Design Guidelines 2020								
HO112	House	No	No	No	Yes	No	No	No	No

PS map ref	Heritage place	External paint controls apply?	alteration	Tree controls apply?	Solar energy system controls apply?	Outbuildings or fences not exempt under Clause 43.01-4	Included on the Victorian Heritage Register under the Heritage Act 2017?	Prohibited uses permitted?	Aboriginal heritage place?
	19 Esplanade, Williamstown								
	Heritage design guidelines:								
	Government Survey Heritage Precinct Heritage Design Guidelines 2020								
HO113	Sturgess House	No	No	No	Yes	No	No	No	No
	23 Esplanade, Williamstown								
	Heritage design guidelines:								
	Government Survey Heritage Precinct Heritage Design Guidelines 2020								
HO114	Fearon Reserve	No	No	Yes	Yes	No	No	No	No
	27 Esplanade, Williamstown								
	Heritage design guidelines:								
	Government Survey Heritage Precinct Heritage Design Guidelines 2020								
	Hannan's Farm (Ramsgate Estate) and Williamstown Beach Heritage Precincts Heritage Design Guidelines 2020								
HO115	'Berean'	No	No	No	Yes	No	No	No	No
	89 Esplanade, Williamstown								
	Heritage design guidelines:								
	Government Survey Heritage Precinct Heritage Design Guidelines 2020								

PS map ref	Heritage place	External paint controls apply?	alteration	Tree controls apply?	Solar energy system controls apply?	Outbuildings or fences not exempt under Clause 43.01-4	on the Victorian	Prohibited uses permitted?	Aboriginal heritage place?
	Hannan's Farm (Ramsgate Estate) and Williamstown Beach Heritage Precincts Heritage Design Guidelines 2020								
HO116	 'Lawn House' (former) 92 Esplanade, Williamstown Heritage design guidelines: Government Survey Heritage Precinct Heritage Design Guidelines 2020 Hannan's Farm (Ramsgate Estate) and Williamstown Beach Heritage Precincts Heritage Design Guidelines 2020 	No	No	No	Yes	No	No	No	No
HO117	Hose 93 Esplanade, Williamstown Heritage design guidelines: Government Survey Heritage Precinct Heritage Design Guidelines 2020 Hannan's Farm (Ramsgate Estate) and Williamstown Beach Heritage Precincts Heritage Design Guidelines 2020	No	Νο	Νο	Yes	Νο	Νο	No	Νο
HO118	Apartments 104 Esplanade, Williamstown Heritage design guidelines: Government Survey Heritage Precinct Heritage Design Guidelines 2020	No	No	No	Yes	No	No	No	No
HO119	'Brittanica'	No	No	No	Yes	No	No	No	No

PS map ref	Heritage place	External paint controls apply?	alteration	Tree controls apply?	Solar energy system controls apply?	Outbuildings or fences not exempt under Clause 43.01-4	on the Victorian	Prohibited uses permitted?	Aboriginal heritage place?
	2 Ferguson Street, Williamstown								
	Heritage design guidelines:								
	Ferguson Street Civic and Commercial Heritage Precinct Heritage Design Guidelines 2020								
	Private Survey Heritage Precinct Heritage Design Guidelines 2020								
HO120	House	No	No	No	Yes	No	No	No	No
	4 Ferguson Street, Williamstown								
	Heritage design guidelines:								
	Ferguson Street Civic and Commercial Heritage Precinct Heritage Design Guidelines 2020								
	Private Survey Heritage Precinct Heritage Design Guidelines 2020								
HO121	Rose of Australia Hotel	No	No	No	Yes	No	No	No	No
	50-54 Ferguson Street, Williamstown								
	Heritage design guidelines:								
	Ferguson Street Civic and Commercial Heritage Precinct Heritage Design Guidelines 2020								
HO122	Melbourne Savings Bank (former)	No	No	No	Yes	No	No	No	No
	56-58 Ferguson Street, Williamstown								
	Heritage design guidelines:								
	Ferguson Street Civic and Commercial Heritage Precinct Heritage Design Guidelines 2020								
HO123	Punshon's Federal Stores (former)	No	No	No	Yes	No	No	No	No

PS map ref	Heritage place	External paint controls apply?	alteration	Tree controls apply?	Solar energy system controls apply?	Outbuildings or fences not exempt under Clause 43.01-4	on the Victorian	Prohibited uses permitted?	Aboriginal heritage place?
	82-84 Ferguson Street, Williamstown								
	Heritage design guidelines:								
	Ferguson Street Civic and Commercial Heritage Precinct Heritage Design Guidelines 2020								
HO124	City of Williamstown Municipal Offices and Town Hall (former) and Drinking Fountain	Yes	Yes	No	Yes	No	No	No	No
	104-112 Ferguson Street, Williamstown								
	Heritage design guidelines:								
	Ferguson Street Civic and Commercial Heritage Precinct Heritage Design Guidelines 2020								
HO125	'Braemar'	Yes	No	No	Yes	No	No	No	No
	182 Ferguson Street, Williamstown								
	Heritage design guidelines:								
	Ferguson Street Civic and Commercial Heritage Precinct Heritage Design Guidelines 2020								
HO126	Bristol Hotel	Yes	No	No	Yes	No	No	No	No
	190 Ferguson Street, Williamstown								
	Heritage design guidelines:								
	Ferguson Street Civic and Commercial Heritage Precinct Heritage Design Guidelines 2020								
HO127	Row Houses	No	No	Yes	Yes	No	No	Yes	No
	6-8 Florence Street, Williamstown North								
HO128	Washingtonia Palm Tree Row	No	No	Yes	Yes	No	No	No	No

PS map ref	Heritage place 8 Florence Street, Williamstown North	External paint controls apply?	alteration	Tree controls apply?	Solar energy system controls apply?	Outbuildings or fences not exempt under Clause 43.01-4	on the Victorian	Prohibited uses permitted?	Aboriginal heritage place?
HO129	 House Forster Street, Williamstown North Heritage design guidelines: Government Survey Heritage Precinct Heritage Design Guidelines 2020 Hannan's Farm (Ramsgate Estate) and Williamstown Beach Heritage Precincts Heritage Design Guidelines 2020 	No	No	No	Yes	No	No	No	No
HO130	Vacuum Oil Company Ltd Depot (former) 29 Francis Street, Yarraville	No	No	Yes	Yes	No	No	Yes	No
HO131	<i>House</i> 1 Freyer Street, Williamstown Heritage design guidelines: Private Survey Heritage Precinct Heritage Design Guidelines 2020	Yes	No	No	Yes	Yes	No	No	No
HO132	 Williamstown Italian Social Club 30 Garden Street, Williamstown Heritage design guidelines: Hannan's Farm (Ramsgate Estate) and Williamstown Beach Heritage Precincts Heritage Design Guidelines 2020 	No	No	No	Yes	No	No	No	No
HO133	House and Fence	No	No	No	Yes	Yes	No	No	No

PS map ref	Heritage place	External paint controls apply?	alteration	Tree controls apply?	Solar energy system controls apply?	Outbuildings or fences not exempt under Clause 43.01-4		Prohibited uses permitted?	Aboriginal heritage place?
	4 Grindlay Street, Newport								
	Heritage design guidelines:								
	Newport and Spotswood Residential Heritage Precincts Heritage Design Guidelines 2020								
HO134	Spotswood Railway Station Complex	Yes	Yes	No	Yes	No	No	No	No
	Hall Street and Hope Street, Spotswood								
HO135	Spotwood Railway Signal Box	Yes	Yes	No	Yes	No	No	No	No
	Junction of Hall Street, Hope Street and Hudson Road, Spotswood								
HO136	Newport Railway Station Complex,	Yes	Yes	No	Yes	No	No	No	No
	Pepper and Lily Trees								
	Hall Street and Melbourne Road, Newport								
	Heritage design guidelines:								
	Newport Civic and Commercial Heritage Precinct Heritage Design Guidelines 2020								
HO137	Newport Commercial Bank (former)	No	No	No	Yes	No	No	No	No
	1 Hall Street, Newport								
	Heritage design guidelines:								
	Newport Civic and Commercial Heritage Precinct Heritage Design Guidelines 2020								
HO138	Junction Hotel	No	No	No	Yes	No	No	No	No
	15 Hall Street, Newport								
	Heritage design guidelines:								

PS map ref	Heritage place	External paint controls apply?	alteration	Tree controls apply?	Solar energy system controls apply?	Outbuildings or fences not exempt under Clause 43.01-4	on the Victorian	Prohibited uses permitted?	Aboriginal heritage place?
	Newport Civic and Commercial Heritage Precinct Heritage Design Guidelines 2020								
HO139	W. Goetz & Sons Ltd Complex (former) 136-140 Hall Street, Newport	No	No	No	Yes	No	No	Yes	No
HO140	Bickford, Smith and Co. Explosives Factory (former) 144-150 Hall Street, Spotswood	No	No	No	Yes	No	No	No	No
HO141	<i>'Alloa'</i> 168 Hall Street, Spotswood	Yes	No	Yes	Yes	No	No	No	No
HO142	House and Soap Factory (former) 184 Hall Street, Spotswood	No	No	Yes	Yes	No	No	No	No
	There is no HO143								
HO144	 Williamstown Railway Station Complex 17 Hanmer Street, Williamstown Heritage design guidelines: Government Survey Heritage Precinct Heritage Design Guidelines 2020 	-	-	-	Yes	-	Yes Ref No H1599	No	No
HO145	 House 6 Hanmer Street, Williamstown Heritage design guidelines: Government Survey Heritage Precinct Heritage Design Guidelines 2020 	Yes	No	Yes	Yes	No	No	No	No
HO146	Terminus Hotel (former)	Yes	No	No	Yes	No	No	No	No

PS map ref	Heritage place	External paint controls apply?	alteration	Tree controls apply?	Solar energy system controls apply?	Outbuildings or fences not exempt under Clause 43.01-4	on the Victorian	Prohibited uses permitted?	Aboriginal heritage place?
	40 Hanmer Street, Williamstown								
	Heritage design guidelines:								
	Government Survey Heritage Precinct Heritage Design Guidelines 2020								
HO147	House	Yes	No	No	Yes	No	No	No	No
	46 Hanmer Street, Williamstown								
	Heritage design guidelines:								
	Government Survey Heritage Precinct Heritage Design Guidelines 2020								
HO148	House	No	No	No	Yes	No	No	No	No
	28 Home Road, Newport								
	Heritage design guidelines:								
	Newport and Spotswood Residential Heritage Precincts Heritage Design Guidelines 2020								
HO149	Home Road Kindergarten	No	No	No	Yes	No	No	No	No
	48-50 Home Road, Newport								
	Heritage design guidelines:								
	Newport and Spotswood Residential Heritage Precincts Heritage Design Guidelines 2020								
HO150	State Savings Bank House	No	No	No	Yes	No	No	No	No
	56 Home Road, Newport								
	Heritage design guidelines:								

PS map ref	Heritage place	External paint controls apply?	alteration	Tree controls apply?	Solar energy system controls apply?	Outbuildings or fences not exempt under Clause 43.01-4	on the Victorian	Prohibited uses permitted?	Aboriginal heritage place?
	Newport and Spotswood Residential Heritage Precincts Heritage Design Guidelines 2020								
HO151	Houses 1-3 Hope Street, Spotswood Heritage design guidelines: Newport and Spotswood Residential Heritage Precincts Heritage Design Guidelines 2020	No	No	No	Yes	No	No	No	No
HO152	Afon Ros Cottage and House 5-7 Hope Street, Spotswood Heritage design guidelines: Newport and Spotswood Residential Heritage Precincts Heritage Design Guidelines 2020	No	No	No	Yes	No	No	No	No
HO154	Spottiswoode Hotel 62 Hudsons Road, Spotswood	Yes	No	No	Yes	No	No	No	No
HO155	Spotswood State Savings Bank (former) 96 Hudsons Road, Spotswood	No	No	No	Yes	No	No	No	No
HO156	House 11 James Street, Williamstown Heritage design guidelines: Private Survey Heritage Precinct Heritage Design Guidelines 2020	No	No	No	Yes	No	No	No	No
HO157	House	No	No	No	Yes	No	No	No	No

PS map ref	Heritage place	External paint controls apply?	Internal alteration controls apply?	Tree controls apply?	Solar energy system controls apply?	Outbuildings or fences not exempt under Clause 43.01-4	on the Victorian	Prohibited uses permitted?	Aboriginal heritage place?
	22 James Street, Williamstown								
	Heritage design guidelines:								
	Private Survey Heritage Precinct Heritage Design Guidelines 2020								
HO158	House	No	No	No	Yes	No	No	No	No
	3 John Street, Williamstown								
	Heritage design guidelines:								
	Private Survey Heritage Precinct Heritage Design Guidelines 2020								
HO159	Shop (former) and Residence	No	No	No	Yes	No	No	No	No
	55 John Street, Williamstown								
	Heritage design guidelines:								
	Private Survey Heritage Precinct Heritage Design Guidelines 2020								
HO160	PrimitiveMethodistChurch (former)	No	No	No	Yes	No	No	No	No
	59-61 John Street, Williamstown								
	Heritage design guidelines:								
	Private Survey Heritage Precinct Heritage Design Guidelines 2020								
HO161	House	Yes	No	No	Yes	No	No	No	No
	8 Junction Street, Newport								
HO162	Britannia Hotel	No	No	No	Yes	No	No	No	No
	14 Kanowna Street, Williamstown								

PS map ref	Heritage place	External paint controls apply?	alteration	Tree controls apply?	Solar energy system controls apply?	Outbuildings or fences not exempt under Clause 43.01-4	on the Victorian	Prohibited uses permitted?	Aboriginal heritage place?
	Heritage design guidelines:								
	Government Survey Heritage Precinct Heritage Design Guidelines 2020								
HO163	'Omega'	No	No	No	Yes	No	No	No	No
	48 Kanowna Street, Williamstown								
	Heritage design guidelines:								
	Government Survey Heritage Precinct Heritage Design Guidelines 2020								
HO164	Laverton State School No. 2857 (former)	Yes	No	No	Yes	No	No	Yes	No
	43 Kiora Street, Altona Meadows								
HO165	Merrett Rifle Range Pavilion (former)	No	No	No	Yes	No	No	No	No
	81 Kororoit Creek Road, Williamstown								
HO167	House	Yes	No	Yes	Yes	Yes	No	No	No
	16 Latrobe Street, Newport								
	Heritage design guidelines:								
	Private Survey Heritage Precinct Heritage Design Guidelines 2020								
HO168	Dennis (Lyons Street) Reserve and Coronation Lamp	Yes –	No	Yes	Yes	No	No	No	No
	Lyons Street and Melbourne Road, Williamstown	lamp only							
	Heritage design guidelines:								
	Government Survey Heritage Precinct Heritage Design Guidelines 2020								

PS map ref	Heritage place	External paint controls apply?	alteration	Tree controls apply?	Solar energy system controls apply?	Outbuildings or fences not exempt under Clause 43.01-4	on the Victorian	Prohibited uses permitted?	Aboriginal heritage place?
HO169	Presbyterian Manse (former)	-	-	-	Yes	-	Yes	No	No
	27 Lyons Street, Williamstown						Ref No		
	Heritage design guidelines:						H229		
	Government Survey Heritage Precinct Heritage Design Guidelines 2020								
HO170	'Rheola'	No	No	No	Yes	No	No	No	No
	28 Lyons Street, Williamstown								
	Heritage design guidelines:								
	Government Survey Heritage Precinct Heritage Design Guidelines 2020								
HO171	House	No	No	No	Yes	No	No	No	No
	9 Maclean Street, Williamstown								
	Heritage design guidelines:								
	Private Survey Heritage Precinct Heritage Design Guidelines 2020								
HO172	House	No	No	No	Yes	No	No	No	No
	3 Macquarie Street, Williamstown								
	Heritage design guidelines:								
	Private Survey Heritage Precinct Heritage Design Guidelines 2020								
HO173	Newport Lakes and Trees (former Newport Quarry)	No	No	Yes	Yes	No	No	No	No
	entrance Margaret Street, Newport								
HO174	House	No	No	No	Yes	No	No	No	No

PS map ref	Heritage place	External paint controls apply?	Internal alteration controls apply?	Tree controls apply?	Solar energy system controls apply?	Outbuildings or fences not exempt under Clause 43.01-4	on the Victorian	Prohibited uses permitted?	Aboriginal heritage place?
	19 Mariner Street, Williamstown								
	Heritage design guidelines:								
	Private Survey Heritage Precinct Heritage Design Guidelines 2020								
HO175	Victorian Railways Type A Electricity substation (former)	No	Yes	No	Yes	No	No	No	No
	1 Market Street, Newport								
HO176	Newport World War 1 Memorial Mason Street, Newport	No	No	No	Yes	No	No	No	No
	Heritage design guidelines:								
	Newport Civic and Commercial Heritage Precinct Heritage Design Guidelines 2020								
HO177	Newport Hotel (former)	Yes	No	No	Yes	No	No	No	No
	1 Mason Street, Newport								
	Heritage design guidelines:								
	Newport Civic and Commercial Heritage Precinct Heritage Design Guidelines 2020								
HO178	Newport Mechanics' Institute (former)	Yes	Yes	No	Yes	No	No	No	No
	13 Mason Street, Newport								
	Heritage design guidelines:								
	Newport Civic and Commercial Heritage Precinct Heritage Design Guidelines 2020								
HO179	Shop and Residence	No	No	No	Yes	No	No	No	No
	15-17 Mason Street, Newport								

PS map ref	Heritage place	External paint controls apply?	alteration	Tree controls apply?	Solar energy system controls apply?	Outbuildings or fences not exempt under Clause 43.01-4	on the Victorian	Prohibited uses permitted?	Aboriginal heritage place?
	Heritage design guidelines:								
	Newport Civic and Commercial Heritage Precinct Heritage Design Guidelines 2020								
HO180	Newport Baptist Church Complex	Yes	Yes -	No	Yes	No	No	No	No
	24-26 Mason Street, Newport		church only						
	Heritage design guidelines:		,						
	Newport Civic and Commercial Heritage Precinct Heritage Design Guidelines 2020								
HO181	House	No	No	No	Yes	No	No	No	No
	35 Mason Street, Newport								
HO182	Christ Church Complex	No	No	No	Yes	No	No	No	No
	59-61 Mason Street, Newport								
HO183	'St Arnaud'	Yes	No	No	Yes	No	No	No	No
	65 Mason Street, Newport								
HO184	House	Yes	No	No	Yes	No	No	No	No
	85 Mason Street, Newport								
	Heritage design guidelines:								
	Newport Civic and Commercial Heritage Precinct Heritage Design Guidelines 2020								
HO185	Victorian Railways Stores Branch Complex and Trees	No	No	Yes	Yes	No	No	Yes	No
	McLister Street, Spotswood								
HO186	WC Thomas & Sons Flour Mill (former)	No	No	No	Yes	No	No	Yes	No

PS map ref	Heritage place	External paint controls apply?	Internal alteration controls apply?	Tree controls apply?	Solar energy system controls apply?	Outbuildings or fences not exempt under Clause 43.01-4	on the Victorian	Prohibited uses permitted?	Aboriginal heritage place?
	1 McRobert Street, Newport								
HO187	Chusan or Chinese Fan Palm Trees	No	No	Yes	Yes	No	No	No	No
	33 Melbourne Road, Williamstown								
	Heritage design guidelines:								
	Government Survey Heritage Precinct Heritage Design Guidelines 2020								
HO188	House	No	No	No	Yes	No	No	No	No
	89 Melbourne Road, Williamstown								
	Heritage design guidelines:								
	Government Survey Heritage Precinct Heritage Design Guidelines 2020								
HO189	House	No	No	No	Yes	No	No	No	No
	110 Melbourne Road, Williamstown								
	Heritage design guidelines:								
	Private Survey Heritage Precinct Heritage Design Guidelines 2020								
HO190	'Cloverley'	No	No	No	Yes	No	No	No	No
	149 Melbourne Road, Williamstown								
	Heritage design guidelines:								
	Private Survey Heritage Precinct Heritage Design Guidelines 2020								
HO191	St. Stephen's Manse	No	No	No	Yes	No	No	No	No
	177 Melbourne Road, Williamstown								

PS map ref	Heritage place	External paint controls apply?	alteration	Tree controls apply?	Solar energy system controls apply?	Outbuildings or fences not exempt under Clause 43.01-4	on the Victorian	Prohibited uses permitted?	Aboriginal heritage place?
	Heritage design guidelines: Private Survey Heritage Precinct Heritage Design Guidelines 2020								
	There is no HO192								
HO193	House and Kauri Pine Tree 242-244 Melbourne Road, Newport Heritage design guidelines: Private Survey Heritage Precinct Heritage Design Guidelines 2020	No	No	Yes	Yes	No	No	No	No
HO194	 Houses 272-274 Melbourne Road, Newport Heritage design guidelines: Private Survey Heritage Precinct Heritage Design Guidelines 2020 	No	No	No	Yes	No	No	No	No
HO195	<i>Houses</i> 278 and 280 Melbourne Road, Newport Heritage design guidelines: Private Survey Heritage Precinct Heritage Design Guidelines 2020	Yes	No	No	Yes	No	No	No	No
HO196	Shop and Dwelling 300-302 Melbourne Road, Newport Heritage design guidelines:	No	No	No	Yes	No	No	No	No

PS map ref	Heritage place	External paint controls apply?	alteration	Tree controls apply?	Solar energy system controls apply?	Outbuildings or fences not exempt under Clause 43.01-4	on the Victorian	Prohibited uses permitted?	Aboriginal heritage place?
	Private Survey Heritage Precinct Heritage Design Guidelines 2020								
HO197	 Masonic Temple No. 5925 405 Melbourne Road, Newport Heritage design guidelines: Newport Civic and Commercial Heritage Precinct Heritage Design Guidelines 2020 	Yes	Yes	No	Yes	No	No	No	No
HO198	House 471 Melbourne Road, Newport	Yes	No	No	Yes	No	No	No	No
HO199	House 481 Melbourne Road, Newport	Yes	No	No	Yes	No	No	No	No
HO200	Spotswood Railway Workshops Complex (former) 561-569 Melbourne Road, Spotswood	No	Yes	Yes	Yes	No	No	No	No
HO201	Melbourne-Geelong Railway Bridge and Stone Ford over the Laverton Creek intersection Merton Street and Railway Avenue, Altona Meadows	No	No	No	Yes	No	No	No	No
HO202	Administration building Part of the Standard Vacuum Refining Company Complex (former) 351- 381 Millers Road, Altona	No	No	No	Yes	No	No	No	No
HO203	Main Outfall Sewer (Hobsons Bay Section)	-	-	-	Yes	-	Yes	No	No

PS map ref	Heritage place	External paint controls apply?	alteration	Tree controls apply?	Solar energy system controls apply?	Outbuildings or fences not exempt under Clause 43.01-4	on the Victorian	Prohibited uses permitted?	Aboriginal heritage place?
	Millers Road to Princes Highway, Brooklyn						Ref No H1932		
HO204	MMBW Brooklyn Pumping Station 87 Millers Road, Altona North	No	No	No	Yes	No	No	No	No
HO205	<i>Fort Gellibrand</i> Battery Road, Williamstown	-	-	-	Yes	-	Yes Ref No H1811	No	No
HO206	 Williamstown Tennis Club Pavilion 73 Morris Street, Williamstown Heritage design guidelines: Government Survey Heritage Precinct Heritage Design Guidelines 2020 	No	No	Yes	Yes	No	No	No	No
HO207	Gellibrand Pier and Breakwater Pier Nelson Place and Battery Road, Williamstown	-	-	-	Yes	-	Yes Ref No H1088 (part)	No	No
HO208	 Williamstown War Memorial Intersection of Nelson Place and Ferguson Street, Williamstown Heritage design guidelines: Government Survey Heritage Precinct Heritage Design Guidelines 2020 	No	No	No	Yes	No	No	No	No
HO209	Alfred Graving Dock	-	-	-	Yes	-	Yes	No	No

PS map ref	Heritage place	External paint controls apply?	alteration	Tree controls apply?	Solar energy system controls apply?	Outbuildings or fences not exempt under Clause 43.01-4	on the Victorian	Prohibited uses permitted?	Aboriginal heritage place?
	Williamstown Dockyard, 2-10 Nelson Place, Williamstown						Ref No H697		
HO210	 Prince of Wales Hotel (former) 1 Nelson Place, Williamstown Heritage design guidelines: Government Survey Heritage Precinct Heritage Design Guidelines 2020 	Yes	No	No	Yes	No	No	No	No
HO211	Oriental Hotel (former) 55 Nelson Place, Williamstown Heritage design guidelines: Government Survey Heritage Precinct Heritage Design Guidelines 2020 Nelson Place Heritage Precinct Heritage Design Guidelines 2020	Yes	No	No	Yes	No	No	No	No
HO212	Royal Hotel (former) 85 Nelson Place, Williamstown Heritage design guidelines: Government Survey Heritage Precinct Heritage Design Guidelines 2020 Nelson Place Heritage Precinct Heritage Design Guidelines 2020	-	-	-	Yes	-	Yes Ref No H1770	No	No
HO213	<i>'Craigantina'</i> 125-129 Nelson Place, Williamstown Heritage design guidelines:	Yes	No	No	Yes	No	No	No	No

PS map ref	Heritage place	External paint controls apply?	Internal alteration controls apply?	Tree controls apply?	Solar energy system controls apply?	Outbuildings or fences not exempt under Clause 43.01-4	on the Victorian	Prohibited uses permitted?	Aboriginal heritage place?
	Government Survey Heritage Precinct Heritage Design Guidelines 2020								
	Nelson Place Heritage Precinct Heritage Design Guidelines 2020								
HO214	Customs House (former)	-	-	-	Yes	-	Yes	No	No
	128 Nelson Place and 18-34 Syme Street, Williamstown						Ref No		
	Heritage design guidelines:						H894		
	Government Survey Heritage Precinct Heritage Design Guidelines 2020								
	Nelson Place Heritage Precinct Heritage Design Guidelines 2020								
HO215	Shops and Residences	Yes	No	No	Yes	No	No	No	No
	131-137 Nelson Place, Williamstown								
	Heritage design guidelines:								
	Government Survey Heritage Precinct Heritage Design Guidelines 2020								
	Nelson Place Heritage Precinct Heritage Design Guidelines 2020								
HO216	English, Scottish and Australian Bank (former)	Yes	No	No	Yes	No	No	No	No
	139 Nelson Place, Williamstown								
	Heritage design guidelines:								
	Government Survey Heritage Precinct Heritage Design Guidelines 2020								

PS map ref	Heritage place	External paint controls apply?	alteration	Tree controls apply?	Solar energy system controls apply?	Outbuildings or fences not exempt under Clause 43.01-4	on the Victorian	Prohibited uses permitted?	Aboriginal heritage place?
	Nelson Place Heritage Precinct Heritage Design Guidelines 2020								
HO217	Shops and Residences	Yes	No	No	Yes	No	No	No	No
	141-143 Nelson Place, Williamstown								
	Heritage design guidelines:								
	Government Survey Heritage Precinct Heritage Design Guidelines 2020								
	Nelson Place Heritage Precinct Heritage Design Guidelines 2020								
HO218	Shops and Residences	Yes	No	No	Yes	No	No	No	No
	145-147 Nelson Place, Williamstown								
	Heritage design guidelines:								
	Government Survey Heritage Precinct Heritage Design Guidelines 2020								
	Nelson Place Heritage Precinct Heritage Design Guidelines 2020								
HO219	Shops and Residences	Yes	No	No	Yes	No	No	No	No
	151-153 Nelson Place, Williamstown								
	Heritage design guidelines:								
	Government Survey Heritage Precinct Heritage Design Guidelines 2020								
	Nelson Place Heritage Precinct Heritage Design Guidelines 2020								
HO220	Bay View Hotel (former) and Shop	Yes	No	No	Yes	No	No	No	No

PS map ref	Heritage place	External paint controls apply?	Internal alteration controls apply?	Tree controls apply?	Solar energy system controls apply?	Outbuildings or fences not exempt under Clause 43.01-4	on the Victorian	Prohibited uses permitted?	Aboriginal heritage place?
	175 Nelson Place, Williamstown								
	Heritage design guidelines:								
	Government Survey Heritage Precinct Heritage Design Guidelines 2020								
	Nelson Place Heritage Precinct Heritage Design Guidelines 2020								
HO221	Bank of Australasia (former)	-	-	-	Yes	-	Yes	No	No
	189 Nelson Place, Williamstown						Ref No H1769		
	Heritage design guidelines:								
	Government Survey Heritage Precinct Heritage Design Guidelines 2020								
	Nelson Place Heritage Precinct Heritage Design Guidelines 2020								
HO222	Commercial Bank Of Australia (former)	Yes	Yes	No	Yes	No	No	No	No
	193 Nelson Place, Williamstown								
	Heritage design guidelines:								
	Government Survey Heritage Precinct Heritage Design Guidelines 2020								
	Nelson Place Heritage Precinct Heritage Design Guidelines 2020								
HO223	'Salisbury Buildings'	Yes	No	No	Yes	No	No	No	No
	195-203 Nelson Place, Williamstown								
	Heritage design guidelines:								

PS map ref	Heritage place	External paint controls apply?	Internal alteration controls apply?	Tree controls apply?	Solar energy system controls apply?	Outbuildings or fences not exempt under Clause 43.01-4	on the Victorian	Prohibited uses permitted?	Aboriginal heritage place?
	Government Survey Heritage Precinct Heritage Design Guidelines 2020								
	Nelson Place Heritage Precinct Heritage Design Guidelines 2020								
HO224	Williamstown Advertiser Building (former),	-	-	-	Yes	-	Yes	No	No
	205 Nelson Place, Williamstown						Ref No		
	Heritage design guidelines:						H865		
	Government Survey Heritage Precinct Heritage Design Guidelines 2020								
	Nelson Place Heritage Precinct Heritage Design Guidelines 2020								
HO225	Yacht Club Hotel	Yes	No	No	Yes	No	No	No	No
	207 Nelson Place, Williamstown								
	Heritage design guidelines:								
	Government Survey Heritage Precinct Heritage Design Guidelines 2020								
	Nelson Place Heritage Precinct Heritage Design Guidelines 2020								
HO226	Modern Buildings	Yes	No	No	Yes	No	No	No	No
	213-215 Nelson Place, Williamstown								
	Heritage design guidelines:								
	Government Survey Heritage Precinct Heritage Design Guidelines 2020								

PS map ref	Heritage place	External paint controls apply?	Internal alteration controls apply?	Tree controls apply?	Solar energy system controls apply?	Outbuildings or fences not exempt under Clause 43.01-4	on the Victorian	Prohibited uses permitted?	Aboriginal heritage place?
	Nelson Place Heritage Precinct Heritage Design Guidelines 2020								
HO227	Residence (also known as Wilkins House (former))	-	-	-	Yes	-	Yes	No	No
	231 Nelson Place, Williamstown						Ref No		
	Heritage design guidelines:						H231		
	Government Survey Heritage Precinct Heritage Design Guidelines 2020								
	Nelson Place Heritage Precinct Heritage Design Guidelines 2020								
HO228	HolyTrinityChurch, Vicarage and Hall	-	-	-	Yes	-	Yes	No	No
	255 Nelson Place, and 2 Pasco Street and 8-12 Pasco Street and 144-158 Aitken Street, Williamstown						Ref No H1734		
	Heritage design guidelines:								
	Government Survey Heritage Precinct Heritage Design Guidelines 2020								
	Nelson Place Heritage Precinct Heritage Design Guidelines 2020								
HO229	Jackson Court	Yes	No	No	Yes	No	No	No	No
	263 Nelson Place, Williamstown								
	Heritage design guidelines:								
	Government Survey Heritage Precinct Heritage Design Guidelines 2020								
	Nelson Place Heritage Precinct Heritage Design Guidelines 2020								

PS map ref	Heritage place	External paint controls apply?	alteration	Tree controls apply?	Solar energy system controls apply?	Outbuildings or fences not exempt under Clause 43.01-4	on the Victorian	Prohibited uses permitted?	Aboriginal heritage place?
HO230	<i>St. Joseph's Roman Catholic Convent and Presbytery</i> 7-9 Newcastle Street, Newport	Yes	No	No	Yes	No	No	No	No
HO231	Sacred Heart Catholic Complex 20 Newcastle Street, Newport	Yes	Yes church only	No	Yes	No	No	No	No
HO232	Newport Coffee Palace (former) 24 Newcastle Street, Newport	Yes	No	No	Yes	No	No	No	No
	There is no HO233								
HO234	<i>Terrace</i> 64-70 North Road, Newport Heritage design guidelines: Newport and Spotswood Residential Heritage Precincts Heritage Design Guidelines 2020	No	No	No	Yes	No	No	No	No
HO235	House 88 North Road, Newport Heritage design guidelines: Newport and Spotswood Residential Heritage Precincts Heritage Design Guidelines 2020	No	No	No	Yes	No	No	No	No
HO236	House 115 North Road, Newport Heritage design guidelines: Private Survey Heritage Precinct Heritage Design Guidelines 2020	No	No	No	Yes	No	No	No	No

PS map ref	Heritage place	External paint controls apply?	alteration	Tree controls apply?	Solar energy system controls apply?	Outbuildings or fences not exempt under Clause 43.01-4	on the Victorian	Prohibited uses permitted?	Aboriginal heritage place?
HO237	House	No	No	No	Yes	No	No	No	No
	127 North Road, Newport								
	Heritage design guidelines:								
	Private Survey Heritage Precinct Heritage Design Guidelines 2020								
HO238	Williamstown Botanical Gardens	-	-	-	Yes	-	Yes	No	No
	97 Osborne Street, Williamstown						Ref No		
	Heritage design guidelines:						H1803		
	Government Survey Heritage Precinct Heritage Design Guidelines 2020								
HO239	House	No	No	No	Yes	No	No	No	No
	21 Osborne Street, Williamstown								
	Heritage design guidelines:								
	Government Survey Heritage Precinct Heritage Design Guidelines 2020								
HO240	House and Pepper Trees	Yes	Yes	No	Yes	No	No	No	No
	54 Osborne Street, Williamstown								
	Heritage design guidelines:								
	Government Survey Heritage Precinct Heritage Design Guidelines 2020								
HO241	Cotton Palm, English Oak and Lily Pilly Trees	No	No	Yes	Yes	No	No	No	No
	197 Osborne Street, Williamstown								
	Heritage design guidelines:								

PS map ref	Heritage place	External paint controls apply?	Internal alteration controls apply?	Tree controls apply?	Solar energy system controls apply?	Outbuildings or fences not exempt under Clause 43.01-4		Prohibited uses permitted?	Aboriginal heritage place?
	Hannan's Farm (Ramsgate Estate) and Williamstown Beach Heritage Precincts Heritage Design Guidelines 2020								
HO242	Williamstown Post and Telegraph Office (former)	Yes	No	No	Yes	No	No	No	No
	1 Parker Street, Williamstown								
	Heritage design guidelines:								
	Government Survey Heritage Precinct Heritage Design								
	Guidelines 2020								
	Nelson Place Heritage Precinct Heritage Design Guidelines 2020								
HO243	Williamstown Chronicle Office (former)	No	No	No	Yes	No	No	No	No
	8 Parker Street, Williamstown								
	Heritage design guidelines:								
	Government Survey Heritage Precinct Heritage Design Guidelines 2020								
	Nelson Place Heritage Precinct Heritage Design Guidelines 2020								
HO244	Maclean Residence and Surgery (former)	No	No	No	Yes	No	No	No	No
	10 Parker Street, Williamstown								
	Heritage design guidelines:								
	Government Survey Heritage Precinct Heritage Design Guidelines 2020								
HO245	Shop and Residence (former)	No	No	No	Yes	No	No	No	No
	28 Parker Street, Williamstown								

PS map ref	Heritage place	External paint controls apply?	alteration	Tree controls apply?	Solar energy system controls apply?	Outbuildings or fences not exempt under Clause 43.01-4	on the Victorian	Prohibited uses permitted?	Aboriginal heritage place?
	Heritage design guidelines:								
	Government Survey Heritage Precinct Heritage Design Guidelines 2020								
HO246	Shops and Residences	No	No	No	Yes	No	No	No	No
	30-32 Parker Street, Williamstown								
	Heritage design guidelines:								
	Government Survey Heritage Precinct Heritage Design Guidelines 2020								
HO247	House	Yes	No	No	Yes	No	No	No	No
	14 Pasco Street, Williamstown								
	Heritage design guidelines:								
	Government Survey Heritage Precinct Heritage Design Guidelines 2020								
HO248	Manchester Unity Independent Order of Oddfellows Hall (former)	Yes	Yes	No	Yes	No	No	No	No
	26 Pasco Street, Williamstown								
	Heritage design guidelines:								
	Government Survey Heritage Precinct Heritage Design Guidelines 2020								
HO249	Tudor House	-	-	-	Yes	-	Yes	No	No
	52-54 Pasco Street, Williamstown						Ref No		
	Heritage design guidelines:						H1857		
	Government Survey Heritage Precinct Heritage Design Guidelines 2020								

PS map ref	Heritage place	External paint controls apply?	alteration	Tree controls apply?	Solar energy system controls apply?	Outbuildings or fences not exempt under Clause 43.01-4	on the Victorian	Prohibited uses permitted?	Aboriginal heritage place?
HO250	'Ashton Villa'	Yes	No	No	Yes	No	No	No	No
	64 Pasco Street, Williamstown								
	Heritage design guidelines:								
	Government Survey Heritage Precinct Heritage Design Guidelines 2020								
HO251	'St. Ayles'	Yes	No	No	Yes	Yes	No	No	No
	72 Pasco Street, Williamstown								
	Heritage design guidelines:								
	Government Survey Heritage Precinct Heritage Design Guidelines 2020								
HO252	Jelly Palm, Stone Pine and Oak Trees	Yes	No	Yes	Yes	No	No	No	No
	74 Pasco Street, Williamstown								
	Heritage design guidelines:								
	Government Survey Heritage Precinct Heritage Design Guidelines 2020								
HO253	WilliamstownHigh School Complex	Yes	No	No	Yes	No	No	No	No
	76 Pasco Street, Williamstown								
	Heritage design guidelines:								
	Government Survey Heritage Precinct Heritage Design Guidelines 2020								
HO254	House	No	No	Yes	Yes	No	No	No	No
	19 Pearson Street, Williamstown								
	Heritage design guidelines:								

PS map ref	Heritage place	External paint controls apply?	alteration	Tree controls apply?	Solar energy system controls apply?	Outbuildings or fences not exempt under Clause 43.01-4	on the Victorian	Prohibited uses permitted?	Aboriginal heritage place?
	Private Survey Heritage Precinct Heritage Design Guidelines 2020								
HO255	Altona Pier Pier Street and The Esplanade, Altona	No	No	No	Yes	No	No	No	No
HO256	Red Robin Hosiery Factory (former) 119 Pier Street, Altona	No	No	No	Yes	No	No	Yes	No
HO257	<i>Cheetham Salt Works (former)</i> Point Cook Road, Laverton	No	No	Yes	Yes	Yes	No	No	No
HO258	North Williamstown Railway Station Complex Power Street, North Williamstown	Yes	No	Yes	Yes	No	No	Yes	No
HO259	BluestoneBridge over Kororoit Creek Princes Highway, Brooklyn	No	No	No	Yes	No	No	No	No
HO260	Laverton Homestead (former) 128 –155 Queen Street, Altona	Yes	Yes	Yes	Yes	No	No	No	No
HO261	Truganina Explosives Magazine Complex (former) and Trees	No	No	Yes	Yes	Yes	No	Yes	Yes
HO262	276 Queen Street, Altona Williamstown Racecourse Site (former) and Canary Island Palm Tree	No	No	Yes	Yes	No	No	No	No
	Racecourse Road, Altona								
HO263	House	Yes	No	No	Yes	No	No	No	No

PS map ref	Heritage place	External paint controls apply?	alteration	Tree controls apply?	Solar energy system controls apply?	Outbuildings or fences not exempt under Clause 43.01-4	on the Victorian	Prohibited uses permitted?	Aboriginal heritage place?
	88 Railway Crescent, Williamstown								
HO264	Williamstown Beach Railway Station Railway Crescent and Railway Place, Williamstown	Yes	No	No	Yes	No	No	No	No
HO265	St Mary's Roman Catholic School and former Church and Camphor Laurel Tree Railway Street North, Altona	Yes	Yes – church only	Yes	Yes	No	No	Yes	No
HO266	<i>House</i> 6 Rennie Street, Williamstown Heritage design guidelines: Private Survey Heritage Precinct Heritage Design Guidelines 2020	No	No	No	Yes	No	No	No	No
HO267	 House 3 Rupert Street, Newport Heritage design guidelines: Newport and Spotswood Residential Heritage Precincts Heritage Design Guidelines 2020 	No	No	No	Yes	No	No	No	No
HO268	Altona Baptist Church 14 Sargood Street, Altona	No	Yes church only	No	Yes	No	No	No	No
HO269	Solomit or Straw House 2 Seaview Crescent, Seaholme	Yes	No	No	Yes	No	No	No	No
HO270	House	No	No	No	Yes	No	No	No	No

PS map ref	Heritage place	External paint controls apply?	alteration	Tree controls apply?	Solar energy system controls apply?	Outbuildings or fences not exempt under Clause 43.01-4	on the Victorian	Prohibited uses permitted?	Aboriginal heritage place?
	4 Smith Street, Williamstown								
	Heritage design guidelines:								
	Government Survey Heritage Precinct Heritage Design Guidelines 2020								
HO271	House	No	No	No	Yes	No	No	No	No
	41 Speight Street, Newport								
	Heritage design guidelines:								
	Newport and Spotswood Residential Heritage Precincts Heritage Design Guidelines 2020								
HO272	'Alcroft'	No	No	No	Yes	No	No	No	No
	13 Station Road, Williamstown								
	Heritage design guidelines:								
	Private Survey Heritage Precinct Heritage Design Guidelines 2020								
HO273	Seaholme Railway Station Complex and Trees	No	No	Yes	Yes	No	No	No	No
	Station Street, Seaholme								
HO275	House	No	No	No	Yes	No	No	No	No
	8 Stevedore Street, Williamstown								
	Heritage design guidelines:								
	Private Survey Heritage Precinct Heritage Design Guidelines 2020								
HO276	'Alroy'	No	No	No	Yes	No	No	Yes	No
	13 Stevedore Street, Williamstown								

PS map ref	Heritage place	External paint controls apply?	Internal alteration controls apply?	Tree controls apply?	Solar energy system controls apply?	Outbuildings or fences not exempt under Clause 43.01-4	on the Victorian	Prohibited uses permitted?	Aboriginal heritage place?
	Heritage design guidelines: Private Survey Heritage Precinct Heritage Design Guidelines 2020								
HO277	Shops (former) and Residence 46-48 Stevedore Street, Williamstown Heritage design guidelines: Private Survey Heritage Precinct Heritage Design Guidelines 2020	Yes	No	No	Yes	No	No	Yes	No
HO278	Napier Hotel (former 52 Stevedore Street, Williamstown Heritage design guidelines: Private Survey Heritage Precinct Heritage Design Guidelines 2020	Yes	No	No	Yes	No	No	Yes	No
HO279	Congregational Church (former) 57 Stevedore Street, Williamstown Heritage design guidelines: Private Survey Heritage Precinct Heritage Design Guidelines 2020	Yes	Yes	No	Yes	No	No	No	No
HO280	SalvationArmy Temple 83 Stevedore Street, Williamstown Heritage design guidelines: Private Survey Heritage Precinct Heritage Design Guidelines 2020	No	Yes	No	Yes	No	No	No	No

HO281 AlfredHotel (former) 92 Stevedore Street, Williamstown						under the Heritage Act 2017?		
92 Stevedore Street, Williamstown	No	No	No	Yes	No	No	No	No
Heritage design guidelines:								
Private Survey Heritage Precinct Heritage Design Guidelines 2020								
HO282 'White House'	No	No	No	Yes	No	No	No	No
5 The Strand, Williamstown								
Heritage design guidelines:								
Private Survey Heritage Precinct Heritage Design Guidelines 2020								
HO283 'Maritimo' Fence	No	No	No	Yes	No	No	No	No
8-9 The Strand, Williamstown								
Heritage design guidelines:								
Private Survey Heritage Precinct Heritage Design Guidelines 2020								
HO284 Terrace Houses and Fence	No	No	Yes	Yes	Yes	No	No	No
10-11 The Strand, Williamstown								
Heritage design guidelines:								
Private Survey Heritage Precinct Heritage Design Guidelines 2020								
HO285 House	No	No	No	Yes	No	No	No	No
12 The Strand, Williamstown								
Heritage design guidelines:								

PS map ref	Heritage place	External paint controls apply?	Internal alteration controls apply?	Tree controls apply?	Solar energy system controls apply?	Outbuildings or fences not exempt under Clause 43.01-4	on the Victorian	Prohibited uses permitted?	Aboriginal heritage place?
	Private Survey Heritage Precinct Heritage Design Guidelines 2020								
HO286	House – formerly 'Craigdoon'	No	No	No	Yes	No	No	No	No
	14 The Strand, Williamstown								
	Heritage design guidelines:								
	Private Survey Heritage Precinct Heritage Design Guidelines 2020								
HO287	'Mandalay' (former Abberton House)	-	-	-	Yes	-	Yes	No	No
	24 The Strand, Williamstown						Ref No		
	Heritage design guidelines:						H232		
	Private Survey Heritage Precinct Heritage Design Guidelines 2020								
HO288	'Tarneit'	No	No	No	Yes	No	No	No	No
	28 The Strand, Williamstown								
	Heritage design guidelines:								
	Private Survey Heritage Precinct Heritage Design Guidelines 2020								
HO289	'Clouera'	No	No	No	Yes	No	No	No	No
	53 The Strand, Williamstown								
	Heritage design guidelines:								
	Private Survey Heritage Precinct Heritage Design Guidelines 2020								
HO290	'Dachet'	Yes	No	No	Yes	No	No	No	No

PS map ref	Heritage place	External paint controls apply?	Internal alteration controls apply?	Tree controls apply?	Solar energy system controls apply?	Outbuildings or fences not exempt under Clause 43.01-4	on the Victorian	Prohibited uses permitted?	Aboriginal heritage place?
	62 The Strand, Williamstown								
	Heritage design guidelines:								
	Private Survey Heritage Precinct Heritage Design Guidelines 2020								
HO291	'Sea Gates'	Yes	No	No	Yes	No	No	No	No
	62 The Strand, Williamstown								
	Heritage design guidelines:								
	Private Survey Heritage Precinct Heritage Design Guidelines 2020								
HO292	'Monomeath'	Yes	No	No	Yes	No	No	No	No
	67-68 The Strand, Wiliamstown								
	Heritage design guidelines:								
	Private Survey Heritage Precinct Heritage Design Guidelines 2020								
HO293	'Allambie'	No	No	No	Yes	No	No	No	No
	69 The Strand, Newport								
	Heritage design guidelines:								
	Private Survey Heritage Precinct Heritage Design Guidelines 2020								
HO294	House	No	No	No	Yes	No	No	No	No
	74 The Strand, Newport								
	Heritage design guidelines:								

PS map ref	Heritage place	External paint controls apply?	alteration	Tree controls apply?	Solar energy system controls apply?	Outbuildings or fences not exempt under Clause 43.01-4	on the Victorian	Prohibited uses permitted?	Aboriginal heritage place?
	Private Survey Heritage Precinct Heritage Design Guidelines 2020								
HO295	House	No	No	No	Yes	No	No	No	No
	75 The Strand, Newport								
	Heritage design guidelines:								
	Private Survey Heritage Precinct Heritage Design Guidelines 2020								
HO296	House	No	No	No	Yes	No	No	No	No
	77 The Strand, Newport								
	Heritage design guidelines:								
	Private Survey Heritage Precinct Heritage Design Guidelines 2020								
HO297	House	No	No	No	Yes	No	No	No	No
	94 The Strand, Williamstown								
	Heritage design guidelines:								
	Private Survey Heritage Precinct Heritage Design Guidelines 2020								
HO299	Police Station, Seargeant, Watch House, Keepers quarters (former)	No	No	No	Yes	No	No	No	No
	8-10 Thompson Street, Williamstown								
	Heritage design guidelines:								
	Government Survey Heritage Precinct Heritage Design								
	Guidelines 2020								

PS map ref	Heritage place	External paint controls apply?	alteration	Tree controls apply?	Solar energy system controls apply?	Outbuildings or fences not exempt under Clause 43.01-4	on the Victorian	Prohibited uses permitted?	Aboriginal heritage place?
HO300	<i>Elm Trees</i> 14 Thompson Street, Williamstown Heritage design guidelines: Government Survey Heritage Precinct Heritage Design Guidelines 2020	No	No	Yes	Yes	No	No	No	No
HO301	 Bridge Hotel (former) 72 Thompson Street, Williamstown Heritage design guidelines: Government Survey Heritage Precinct Heritage Design Guidelines 2020 	-	-	-	Yes	-	Yes Ref No H1792	No	No
HO302	<i>House</i> 97 Thompson Street, Williamstown Heritage design guidelines: Government Survey Heritage Precinct Heritage Design Guidelines 2020	Yes	No	No	Yes	No	No	No	No
HO303	Commonwealth Oil Refinery Complex (former) 32-54 Toll Drive, Altona North There is no HO304	No	No	No	Yes	No	No	Yes	No
HO305	Phaup's Beach Hotel (former) 41 Twyford Street, Williamstown Heritage design guidelines:	No	No	No	Yes	No	No	No	No

PS map ref	Heritage place	External paint controls apply?	alteration	Tree controls apply?	Solar energy system controls apply?	Outbuildings or fences not exempt under Clause 43.01-4	on the Victorian	Prohibited uses permitted?	Aboriginal heritage place?
	Government Survey Heritage Precinct Heritage Design Guidelines 2020								
HO306	Norfolk Island Pines 50 Verdon Street, Williamstown Heritage design guidelines:	Yes	No	Yes	Yes	No	No	No	No
	Government Survey Heritage Precinct Heritage Design Guidelines 2020								
HO307	House 75 Verdon Street, Williamstown Heritage design guidelines: Government Survey Heritage Precinct Heritage Design Guidelines 2020	Yes	No	No	Yes	No	No	No	No
HO308	<i>'Erith'</i> 95 Verdon Street, Williamstown Heritage design guidelines: Government Survey Heritage Precinct Heritage Design Guidelines 2020	Yes	No	No	Yes	No	No	No	No
HO309	<i>Wild Kaffir Plum Tree</i> 49 Victoria Street, Williamstown Heritage design guidelines: Hannan's Farm (Ramsgate Estate) and Williamstown Beach Heritage Precincts Heritage Design Guidelines 2020	Yes	No	Yes	Yes	No	No	No	No

PS map ref	Heritage place	External paint controls apply?	alteration	Tree controls apply?	Solar energy system controls apply?	Outbuildings or fences not exempt under Clause 43.01-4	on the Victorian	Prohibited uses permitted?	Aboriginal heritage place?
HO310	House	Yes	No	No	Yes	No	No	No	No
	51 Victoria Street, Williamstown								
	Heritage design guidelines:								
	Hannan's Farm (Ramsgate Estate) and Williamstown Beach Heritage Precincts Heritage Design Guidelines 2020								
HO311	Kauri Pine and Ginkgo Tree	Yes	No	Yes	Yes	No	No	No	No
	60 Victoria Street, Williamstown								
	Heritage design guidelines:								
	Hannan's Farm (Ramsgate Estate) and Williamstown Beach Heritage Precincts Heritage Design Guidelines 2020								
HO312	House	Yes	No	No	Yes	No	No	No	No
	80 Victoria Street, Williamstown								
	Heritage design guidelines:								
	Hannan's Farm (Ramsgate Estate) and Williamstown Beach Heritage Precincts Heritage Design Guidelines 2020								
HO313	Williamstown Croquet Club Pavilion	Yes	No	No	Yes	No	No	No	No
	104 Victoria Street, Williamstown								
	Heritage design guidelines:								
	Hannan's Farm (Ramsgate Estate) and Williamstown Beach Heritage Precincts Heritage Design Guidelines 2020								

PS map ref	Heritage place	External paint controls apply?	Internal alteration controls apply?	Tree controls apply?	Solar energy system controls apply?	Outbuildings or fences not exempt under Clause 43.01-4	on the Victorian	Prohibited uses permitted?	Aboriginal heritage place?
HO314	House	Yes	No	Yes	Yes	Yes	No	No	No
	115 Victoria Street, Williamstown								
	Heritage design guidelines:								
	Hannan's Farm (Ramsgate Estate) and Williamstown Beach Heritage Precincts Heritage Design Guidelines 2020								
HO315	Rifle Club Hotel	Yes	No	No	Yes	No	No	No	No
	121 Victoria Street, Williamstown								
	Heritage design guidelines:								
	Hannan's Farm (Ramsgate Estate) and Williamstown Beach Heritage Precincts Heritage Design Guidelines 2020								
HO316	House	No	No	No	Yes	No	No	No	No
	1 Yarra Street, Williamstown								
	Heritage design guidelines:								
	Hannan's Farm (Ramsgate Estate) and Williamstown Beach Heritage Precincts Heritage Design Guidelines 2020								
HO323	War Service Homes Commission Precinct	No	No	No	Yes	No	No	No	No
	Melbourne Road (part), Hudsons Road (part), Reed Street (part), Spotswood								
	Statement of significance:								
	War Service Homes Commission Precinct (HO323) Statement of Significance, September 2023								

PS map ref	Heritage place	External paint controls apply?	Internal alteration controls apply?	Tree controls apply?	Solar energy system controls apply?	Outbuildings or fences not exempt under Clause 43.01-4	on the Victorian	Prohibited uses permitted?	Aboriginal heritage place?
	Heritage design guidelines:								
	Newport and Spotswood Residential Heritage Precincts Heritage Design Guidelines 2020								
HO324	Alloa Park Estate Precinct	No	No	No	Yes	No	No	No	No
	154 – 170 Hall Street, Spotswood								
	Statement of significance:								
	Alloa Park Estate Precinct (HO324) Statement of Significance, September 2023								
	Heritage design guidelines:								
	Newport and Spotswood Residential Heritage Precincts Heritage Design Guidelines 2020								
HO325	Australian Glass Manufacturers' Housing Heritage Precinct	No	No	No	Yes	No	No	No	No
	Bernard Street, Robb Street and 36 Craig Street, Spotswood								
	Statement of significance:								
	Australian Glass Manufacturers' Housing Heritage Precinct (HO325) Statement of Significance, September 2023								
	Heritage design guidelines:								
	Newport and Spotswood Residential Heritage Precincts Heritage Design Guidelines 2020								
HO326	Spotswood State School No. 3659 598 Melbourne Road, Spotswood	No	No	No	Yes	No	No	No	No

PS map ref	Heritage place	External paint controls apply?	Internal alteration controls apply?	Tree controls apply?	Solar energy system controls apply?	Outbuildings or fences not exempt under Clause 43.01-4		Prohibited uses permitted?	Aboriginal heritage place?
	Statement of significance:								
	Spotswood State School No. 3659 (HO326) Statement of Significance, September 2023								
HO327	Shops	No	No	No	Yes	No	No	No	No
	87-89 Hudsons Road, Spotswood								
	Statement of significance:								
	Shops at 87-89 Hudsons Road, Spotswood (HO327) Statement of Significance, September 2023								
HO328	Baco Food Products Factory	No	No	No	Yes	No	No	No	No
	121-129 Craig Street, Spotswood								
	Statement of significance:								
	Baco Food Products Factory (HO328) Statement of Significance, September 2023								

SCHEDULE TO CLAUSE 72.04 DOCUMENTS INCORPORATED IN THIS PLANNING 24/09/2018 C88 SCHEME

Incorporated documents 1.0

//
Proposed C137hbay

Name of document	Introduced by:
AGM Factory Complex (Former) (HO46), Statement of Significance, September 2023	C137hbay
Alloa Park Estate Heritage Precinct (HO324), Statement of Significance, September 2023	C137hbay
Australian Glass Manufacturers' Housing Heritage Precinct (HO325), Statement of Significance, September 2023	C137hbay
Altona North Comprehensive Development Plan, August 2018	C88
Altona North Development Contributions Plan, August 2018	C88
Baco Food Products Factory (HO328), Statement of Significance, September 2023	C137hbay
Construction and extension of one dwelling on a lot between $300m^2$ and $500m^2$, 1 May 2014	GC9
Cox's Garden Heritage Precinct Heritage Design Guidelines, September 2021.	C131hbay
Ferguson Street Civic and Commercial Heritage Precinct Heritage Design Guidelines, September 2021.	C131hbay
Government Survey Heritage Precinct Heritage Design Guidelines, September 2021.	C131hbay
Guidelines for Alterations and Additions to Dwellings in Heritage Areas in Hobsons Bay 2006	C34
Guidelines for Infill Development in Heritage Areas in Hobsons Bay 2006	C34
Hannan's Farm (Ramsgate Estate) and Williamstown Beach Heritage Precincts Heritage Design Guidelines, September 2021.	C131hbay
Housing Commission of Victoria Estates Heritage Precincts Heritage Design Guidelines, September 2021.	C131hbay
Kororoit Creek Road, Williamstown North Level Crossing Removal Project Incorporated Document, June 2017	C111
Laverton Rail Upgrade Project, September 2008	C69
Medical Centre and Pharmacy at 196 – 200 Hall Street, Spotswood, July 2010	C67
Nelson Place Heritage Precinct Heritage Design Guidelines, September 2021.	C131hbay
Newport and Spotswood Residential Heritage Precincts Heritage Design Guidelines, September 2021.	C131hbay
Newport Civic and Commercial Precinct Heritage Design Guidelines, September 2021.	C131hbay
Outer Suburban Arterial Roads - Western Package Incorporated Document, June 2017	GC74
Shops 87-89 Hudson Road, Spotswood (HO327), Statement of Significance, September 2023	C137hbay
Spotswood Residential Heritage Precinct (HO30), Statement of Significance, September 2023	C137hbay
Spotswood State School No. 3659 (HO326), Statement of Significance, September 2023	C137hbay

Name of document	Introduced by:
Point Gellibrand Coastal Heritage Park Master Plan - Revised July 2003	C24
Port Phillip Woollen Mill Development Contributions Plan 2015-25, April 2016 (Amended July 2017)	GC75
Private Survey Heritage Precinct Heritage Design Guidelines, September 2021.	C131hbay
West Gate Tunnel Project Incorporated Document, December 2017	GC93
War Service Homes Commission Precinct (HO323), Statement of Significance, September 2023	C137hbay

31/07/2018 SCHEDULE TO CLAUSE 72.08 BACKGROUND DOCUMENTS

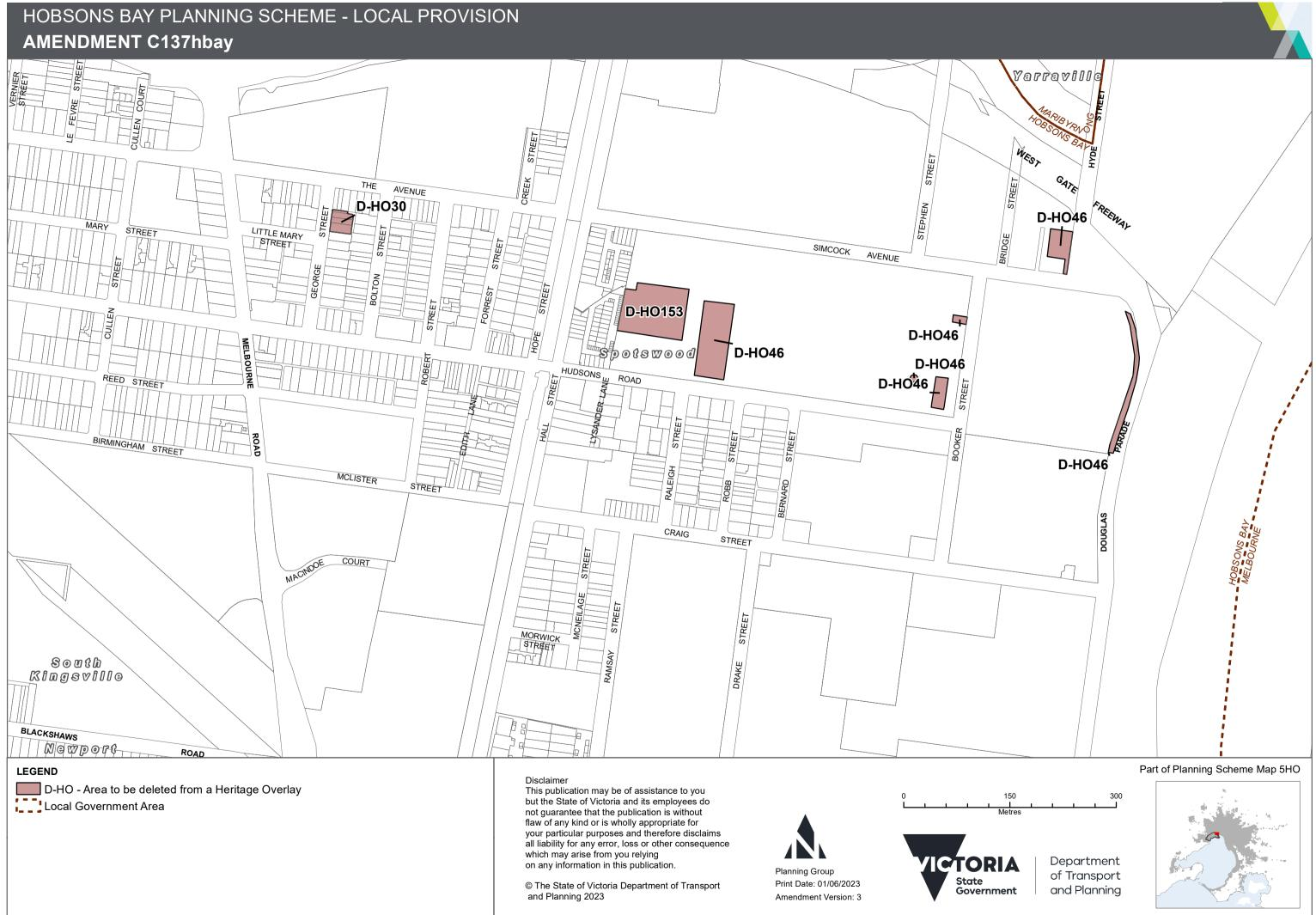
1.0 Background documents

--/--/ Proposed C137hbay

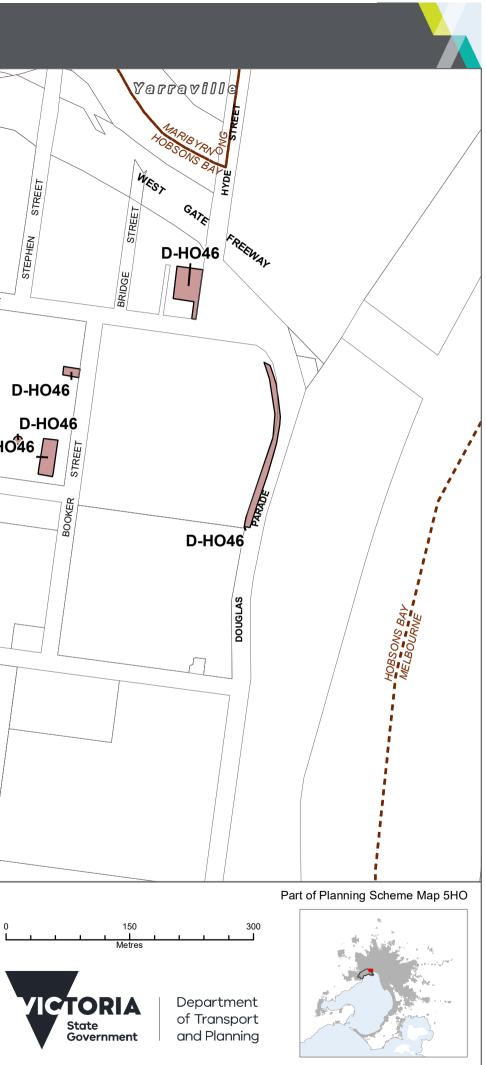
Name of background document	Amendment number - clause reference
Activity Centre Strategy 2019-36 (Hobsons Bay City Council, July 2019)	C131hbay 11.03-1L
A Fair Hobsons Bay for All 2019-2023 (Hobsons Bay City Council,	C131hbay
September 2019)	15.01-2L
	17.03-2L
	17.04-1L
Biodiversity Strategy 2017–22 (Hobsons Bay City Council, February	C131hbay
2017)	12.01-1L
Burns Road Industrial Estate Structure Plan (Ratio Consultants, August	NFPS
1997)	15.01-2L
Climate Change Adaptation Plan 2013-18 (Hobsons Bay City Council,	C131hbay
2013)	13.03-1L
Community Facility Planning Principles (Hobsons Bay City Council,	C131hbay
2008)	19.02-4L
Community Greenhouse Strategy 2013-30 (Hobsons Bay City Council,	C131hbay
2013)	13.03-1L
Electronic Gaming Machines (EGMs) in Hobsons Bay Background	C112
Paper (Hobsons Bay City Council, 2014)	52.28
Experience Hobsons Bay Tourism Strategy 2019-2024 (Hobsons Bay	C131hbay
City Council, 2019)	02.03
Hobsons Bay 2030 Community Vision (Hobsons Bay City Council,	C131hbay
February 2017)	11.02-1L
Hobsons Bay Advertising Signs Guidelines (Hobsons Bay City Council,	C131hbay
June 1999)	15.01-1L
Hobsons Bay Affordable Housing Policy Statement (Hobsons Bay City	C131hbay
Council, April 2016)	16.01-1L
Hobsons Bay Council Plan 2017-2021 (City of Hobsons Bay, 2017)	C131hbay
	02.02
Hobsons Bay Economic Development Strategy 2015–2020 (Hobsons	C131hbay
Bay City Council, 2015)	15.01-2L
	17.03-2L

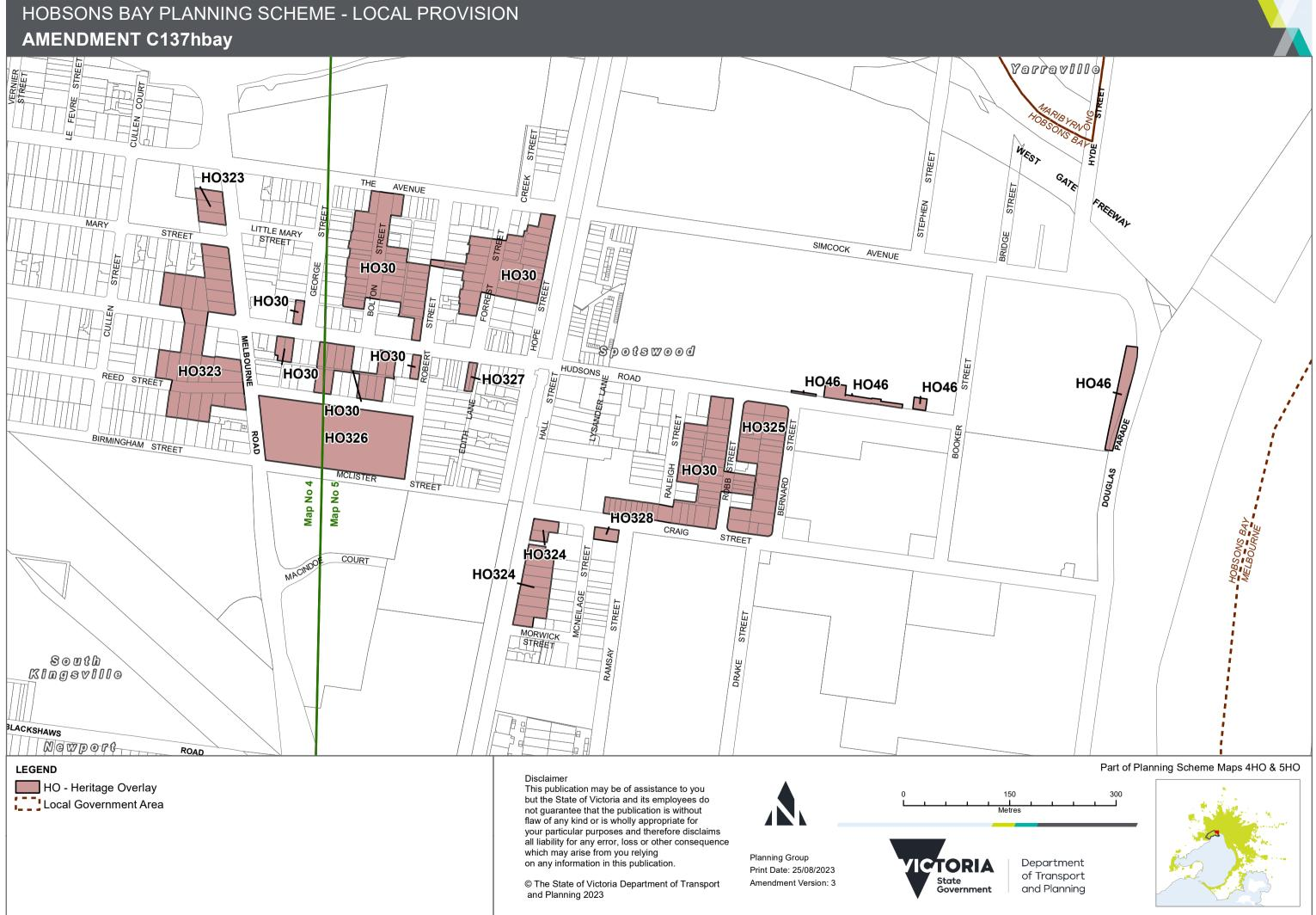
Name of background document	Amendment number - clause reference
	17.04-1L
Hobsons Bay Heritage Study (Hobsons Bay City Council et al., 2007	C107, C125
Amended 2017)	15.03-1L
Hobsons Bay Housing Strategy (Hobsons Bay City Council, July 2019)	C131hbay
	13.07-1L
	16.01-1L
	17.02-2L
Hobsons Bay Industrial Development Design Guidelines (Hobsons	C33
Bay City Council, June 2008)	15.01-2L
	17.03-1L
Hobsons Bay Industrial Land Management Strategy (Hobsons Bay	C33
City Council, June 2008)	15.01-2L
	17.03-1L
Hobsons Bay Integrated Transport Plan 2017-2030 (Hobsons Bay	C131hbay
City Council, November 2017)	15.01-3L
	18.01-2L
	18.02-2L
Hobsons Bay Landscape Design Guidelines (Hobsons Bay City	C131hbay
Council, April 1999)	19.02-6L
Hobsons Bay Neighbourhood Character Study 2019 (Hobsons Bay	C131hbay
City Council, July 2019)	15.01-1L
	15.01-5L
Hobsons Bay Problem Gambling – Electronic Gaming Machines (EGM)	C112
Policy Statement (Hobsons Bay City Council, July 2015)	52.28
Hobsons Bay Preparing Social Impact Assessment – Applicant	C112
Guidelines (Hobsons Bay City Council, March 2011)	52.28
Hobsons Bay Strategic Bicycle Plan (Traffix Group, March 2003)	C131hbay
	15.01-3L
	18.02-2L
Kororoit Creek Masterplan (Thompson Berrill Landscape Design,	C87
November 2006)	19.02-6L
Kororoit Creek Regional Strategy 2005-2030 (Land Design Partnership	C87
Pty Ltd, September 2006)	

Name of background document	Amendment number - clause reference
Laverton Together Urban Design Framework (Hansen Partnership,	C131hbay
April 2006)	11.03-1L
Lettering and Signs on Buildings c1850-1900, National Trust of	C131hbay
Australia (Australian Council of National Trusts, March 1984)	15.01-1L
Living Hobsons Bay: an Integrated Water Management Plan 2014-2019	C131hbay
(Hobsons Bay City Council, November 2014)	12.02-1L
	19.03-3L
Open Space Strategy (Hobsons Bay City Council, June 2018)	C131hbay
	19.02-6L
Point Gellibrand Park Coastal Heritage Park Master Plan (Parks	C131hbay
Victoria, Revised July 2003)	19.02-6L
Public Art Strategy 2016-2020 (Hobsons Bay City Council, 2016)	C131hbay
	19-02-4L
Spotswood Activity Centre Structure Plan Heritage Review (RBA	C137hbay
Consultants, September 2023)	43.01
Universal Design Policy Statement (Hobsons Bay City Council & Allen	C131hbay
Kong Architect, September 2017)	16.01-1L
Urban Forest Strategy 2020 (Hobsons Bay City Council, 2020)	C131hbay
	15.01-1L
	15.01-2L
	15.01-5L
	15.02-1L
	15.03-1L
Williamstown Foreshore Strategic Plan (Parks Victoria, 2010)	C63
	19.02-6L















Statement of Significance: Spotswood Residential Heritage Precinct





What is significant?

The Spotswood Residential Heritage Precinct, which comprises all land in HO30 and includes houses east and west of the railway line. Places west of the railway are located in an area bound by McLister Street (south), The Avenue (north) and Melbourne Road (west). East of the railway, the precinct includes places to Craig, Raleigh and Robb streets.

Contributory elements:

The following original features contribute to the significance of the Spotswood Residential Heritage Precinct:

- Generally intact single storey houses dating from the late 19th century to the end of the Interwar period (circa 1945), one with an attached shop,
- Subdivision patterns established during the late 19th and early 20th centuries,
- · Consistent setbacks,
- Intact roof forms (hipped, gabled, gambrel etc.) and cladding (including corrugated metal sheeting and terracotta tiling),
- Rendered or brick chimneys, as well as terracotta pots,
- Roof detailing such as decorative terracotta cresting and/or finials, and to gable ends (shingling, weatherboards, half-timbering/battens, rendered finishes),
- Intact painted timber-framed walls with a range of cladding including ashlar boarding, weatherboards, (bands of) shingled boards,
- Intact face brick walls or porches,
- General timber detailing, including exposed rafter ends, brackets, decorative friezes (fretwork, spindles, etc.), turned timber posts, etc.
- Verandahs, usually with timber detailing though some with cast iron friezes, and porches with brick piers and the like,
- Decorative elements, usually classicising detailing such as cornices, brackets, pediments,

This document is an incorporated document in the Hobsons Bay Planning Scheme pursuant to section 6(2)(j) of the *Planning* and Environment Act 1987

- Timber-framed windows including double-hung sashes, casements with toplights, bay windows, some with awnings or hoods,
- Front doors usually timber, panelled and/or with glass panes, often with transom windows and/or sidelights,
- Front fences, mainly original low masonry (Interwar period),
- Minimal garden settings,
- · Kerbing and channelling, and
- · Complementary street plantings.

How is it significant?

The Spotswood Residential Heritage Precinct is of local historic and aesthetic significance to the City of Hobsons Bay.

Why is it significant?

Historically, it is significant for its ability to demonstrate the key phases of development in Spotswood during the late Victorian, Federation, and Interwar (through to the end of WWII), which was a consequence of the development of industries and railway-related infrastructure in the area. (Criterion A)

Aesthetically, it is significant for the its consistent housing stock from the late Victorian, Federation and Interwar periods. It is notable for its consistent character, which is derived from the predominantly weatherboard single storey detached houses that have similar form, scale, detailing and materials. Most houses have a verandah or porch to the front and many retain original decorative features to their facades. Compared with other precincts in the Municipality, houses in Spotswood often occur in groups of two or more similar buildings, suggesting the work of a particular builder/developer.

The historic character of some streets is enhanced by an established canopy of mature exotic street trees. (Criterion D)

Primary source

Spotswood Activity Centre Structure Plan Heritage Study 2023

Number	Address	Grade
1	Bolton Street	Contributory
3	Bolton Street	Contributory
5	Bolton Street	Contributory
7	Bolton Street	Contributory
8	Bolton Street	Contributory
11	Bolton Street	Contributory
12	Bolton Street	Contributory
18	Bolton Street	Contributory
20	Bolton Street	Contributory
21	Bolton Street	Contributory
23	Bolton Street	Contributory
27	Bolton Street	Contributory
29	Bolton Street	Contributory
31	Bolton Street	Contributory
42	Craig Street	Contributory
46	Craig Street	Contributory
48	Craig Street	Contributory
50	Craig Street	Contributory
52	Craig Street	Contributory
54	Craig Street	Contributory
56	Craig Street	Contributory
60	Craig Street	Contributory
64	Craig Street	Contributory
66	Craig Street	Contributory
68	Craig Street	Contributory
70	Craig Street	Contributory
7	Forrest Street	Contributory
9	Forrest Street	Contributory
10	Forrest Street	Contributory
12	Forrest Street	Contributory
14	Forrest Street	Contributory
15	Forrest Street	Contributory
19	Forrest Street	Contributory
20	Forrest Street	Contributory
21	Forrest Street	Contributory
22	Forrest Street	Contributory
24	Forrest Street	Contributory
1	George Street	Contributory
3	George Street	Contributory
3 5	George Street	Contributory
6	George Street	Contributory
9	George Street	Contributory
10	George Street	Contributory
11	George Street	Contributory
12	George Street	Contributory
14	George Street	Contributory
16	George Street	Contributory
18	George Street	Contributory
20	George Street	Contributory
20	George Street	Contributory
22	George Street	Contributory
23	George Street	Contributory
9	Hope Street	Contributory
9 11	Hope Street	Contributory
11	Tope Sileel	Contributory

This document is an incorporated document in the Hobsons Bay Planning Scheme pursuant to section 6(2)(j) of the *Planning* and Environment Act 1987

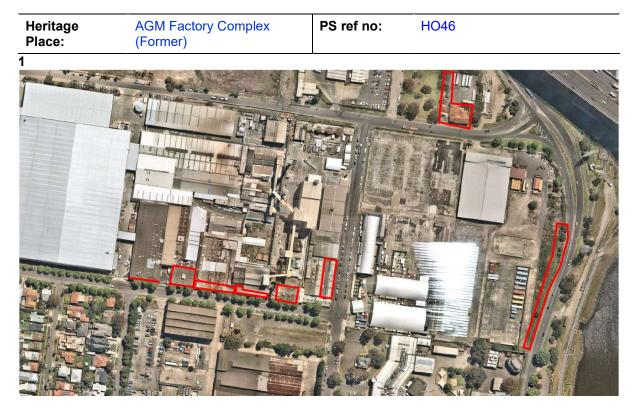
13	Hope Street	Contributory
37	Hope Street	Contributory
39	Hope Street	Contributory
57	Hope Street	Contributory
61	Hope Street	Contributory
63	Hope Street	Contributory
65	Hope Street	Contributory
67	Hope Street	Contributory
41	Hudsons Road	Contributory
43	Hudsons Road	Contributory
104	Hudsons Road	Contributory
105	Hudsons Road	Contributory
111	Hudsons Road	Contributory
113	Hudsons Road	Contributory
121	Hudsons Road	Contributory
123	Hudsons Road	Contributory
125	Hudsons Road	Contributory
127	Hudsons Road	Contributory
128	Hudsons Road	Contributory
135	Hudsons Road	Contributory
137	Hudsons Road	Contributory
2	McLister Street	Contributory
6	Raleigh Street	Contributory
8	Raleigh Street	Contributory
12	Raleigh Street	Contributory
14	Raleigh Street	Contributory
16	Raleigh Street	Contributory
18	Raleigh Street	Contributory
20	Raleigh Street	Contributory
4		
8	Reed Street	Contributory
	Reed Street	Contributory
16	Reed Street	Contributory
18	Reed Street	Contributory
1	Robb Street	Contributory
3	Robb Street	Contributory
7	Robb Street	Contributory
v	Robb Street	Contributory
10	Robb Street	Contributory
11	Robb Street	Contributory
13	Robb Street	Contributory
14	Robb Street	Contributory
15	Robb Street	Contributory
21	Robb Street	Contributory
35	Robert Street	Contributory
37	Robert Street	Contributory
39	Robert Street	Contributory
41	Robert Street	Contributory
43	Robert Street	Contributory
45	Robert Street	Contributory
46	Robert Street	Contributory
47	Robert Street	Contributory
48	Robert Street	Contributory
49	Robert Street	Contributory
51	Robert Street	Contributory
53	Robert Street	Contributory
55	Robert Street	Contributory

This document is an incorporated document in the Hobsons Bay Planning Scheme pursuant to section 6(2)(j) of the *Planning* and Environment Act 1987

57	Robert Street	Contributory
59	Robert Street	Contributory
29	The Avenue	Contributory
31	The Avenue	Contributory
35	The Avenue	Contributory
37	The Avenue	Contributory
39	The Avenue	Contributory
41	The Avenue	Contributory

This document is an incorporated document in the Hobsons Bay Planning Scheme pursuant to section 6(2)(j) of the *Planning* and Environment Act 1987

Statement of Significance: AGM Factory Complex (Former)



What is significant?

The AGM Factory Complex (Former) across four sites in Spotswood is significant. This vast, densely developed industrial site emerged east of Booker Street during the late Victorian period and expanded west, southwest and north during the early 20th century as a principal site of production for the nationally important company Australian Glass Manufacturers Co Ltd (AGM) (1915-39) and descendent Australian Consolidated Industries (ACI) (1939-98). Due to recent redevelopment, much of the historic built fabric has been lost or compromised; however, some significant elements survive.

Contributory Elements

The significant components are:

- Basalt Wall (1897), west of Douglas Parade,
- AGM Company Headquarters (1916); Tennis Clubhouse, excluding the south skillion (circa 1916); and WWII air raid shelter/bunker north side of Simcock Avenue,
- Moulded Plastics Factory, east bay (that is, excluding west bay) west side of Booker Street, and
- Gabled Workshop, (brick section only); Glassmaking Plant two and single storey sections (circa 1934); Office Building and Street Wall (early 1950s) north side of Hudsons Road.

The extent of the significant fabric of the various buildings differs. In some instances, the building was erected at one point in time and the three-dimensional form remains. In other cases, the extant brick façade was added to the front of a pre-existing shed (such as to some of the buildings on the north side of Hudson Road).

How is it significant?

The AGM Factory Complex (Former) is of local historical, rarity, representative, and aesthetic significance to the City of Hobsons Bay.

This document is an incorporated document in the Hobsons Bay Planning Scheme pursuant to section 6(2)(j) of the *Planning* and Environment Act 1987

Why is it significant?

The AGM Factory Complex (Former) is of historical significance as a long-standing, continuously operating industrial complex, possibly the oldest in metropolitan Melbourne. The present industrial fabric is illustrative of the various phases of the development that characterised its growth from the late 19th century. Charting its progressive expansion from its original holding east to the west of Booker Street and beyond during the interwar year and marked consolidation during postwar years as the place evolved into a colossal, tightly packed quarter of technically advanced factories, administrative buildings, staff amenities, warehouses, and furnaces. The presence and character of which came to define the locale, underlying Spotswood's reputation as a notable industrial suburb in Melbourne. Generations of local men and women have laboured at the complex, which was a major employer for much of its history. The associations of the place with the glassmaking industry and the various iterations of its nationally noteworthy parent company – Felton, Grimwade & Co/Melbourne Glass Bottle Works, Australian Glass Manufacturers Co Ltd, and Australian Consolidated Industries, and its many subsidiaries – is also of note. (Criterion A)

The AGM Factory Complex (Former) is of representative significance as an extensive industrial complex with intact building fabric from its key phases of development being the Victorian, Federation, Interwar and Postwar periods. The near-continuous street wall of masonry buildings/facades along Hudsons Road forms a highly evocative industrial streetscape of fabric mainly dating to the Interwar (red brick) and Postwar (cream brick) periods, reflecting the scale of facilities required at the place (Criterion D).

As a complex, it consists of an unusually varied range of industrial buildings and staff facilities, for which there is no ready comparison in the municipality and few in Melbourne. Of these, the rare surviving elements are the Basalt Wall, Tennis Club, and parabolic WWII Bunker (Criterion B).

The elements of particular aesthetic significance are:

- the Basalt Wall (1897, Victorian period), a long and finely made wall with landmark qualities,
- AGM Company Headquarters (1916, Federation period), a good and intact example of the Free Style in red brick with a terracotta tiled roof and a symmetrical façade design with an original entrance canopy, and
- Glassmaking Plant (circa 1931, Interwar Period), an unusually restrained façade design articulated with minimal masonry and with large, openable steel-framed windows reflecting the manufacturing function of the building (and the need for good lighting and ventilation) (Criterion E).

Primary source

Spotswood Activity Centre Structure Plan Heritage Study 2023

Number	Address	Grade
1 (part), 8 and 21 (part)	Simcock Avenue	Contributory

Statement of Significance: War Service Homes Commission Precinct



623 Melbourne Road

619 Hudsons Road

What is significant?

The single storey houses at 605–609 + 613–631 Melbourne Road (odds only), 153–155 and 154–160 Hudsons Road, and 25– 33 and 28–36 Reed Street, developed on land acquired by the War Service Homes Commission to develop low-cost housing, are significant to the City of Hobsons Bay.

The precinct forms part of a large parcel acquired in 1920 by the War Service Homes Commission and subdivided to create 250 residential lots for low cost housing. Initially construction was concentrated at the east of the precinct including in Birmingham Street, Reed Street, Hudson Road, Mary Street and Melbourne Road whereby in 1925 some 50 homes had been constructed.

After this initial burst of construction, houses were built on most of the hitherto vacant lots along Melbourne Road such that the east part of the subdivision was nearly fully developed by 1930. Construction continued across the broader subdivision, generally in a westwards direction, during the late Interwar period and into the Post-WWII period. Later in the 20th century and more recently, many of the original Interwar and Post-WWII period places have been replaced leaving only a largely intact area to the east end of the original subdivision.

Contributory elements:

Contributory places include:

- 153, 154, 155, 160 Hudsons Road,
- 605, 607, 609, 613, 615, 617, 619, 621, 623, 627, 629, 631 Melbourne Road,
- 27, 29, 30, 32, 33, 34, 36 Reed Street.

The following original elements also contribute to the significance of the place:

- Hipped or gabled roof forms, clad in terracotta tiles, with timber lined soffits and some with exposed rafter ends.
- Red brick chimneys, some capped with a clinker brick soldier course. Chimneys are squat to gabled roof places and tall to hipped roof places.
- · Gabled ends with timber shingled skirts or timber battens and sheeting.

This document is an incorporated document in the Hobsons Bay Planning Scheme pursuant to section 6(2)(j) of the *Planning* and Environment Act 1987

- Verandahs and porches created by an extension of the main roof form or a separate gable end, either timber-framed or supported by timber posts (some paired) on brick piers (with only a few with balustrade walls).
- Walls clad in weatherboards.
- Timber-framed windows, mostly box framed with either double hung sashes (often with a multipaned upper sash, some with lead light and decorative glass) or casements.
- Single width vehicle crossovers.
- Intact subdivision pattern.
- · Consistent setbacks.
- Concrete kerb and channelling.

The following places and elements do not contribute to the significance of the place:

- Non-original front and rear alterations and additions.
- Carports to the front setback.

How is it significant?

The War Service Homes Commission Precinct is of historical and representative significance to the City of Hobsons Bay.

Why is it significant?

The War Service Homes Commission Precinct is of historical significance as it demonstrates the efforts of the War Service Homes Commission to facilitate low-cost residential development for those of limited means under the provisions of the Housing and Reclamation Act (1920). The Act provided the War Service Homes Commission with the power to acquire land and develop housing to be sold at low cost to families of 'small means'. Housing was to be constructed to designs developed by the State Savings Bank under the supervision of Chief Architectural G Burridge Leith. The precinct consists of the intact remnants of a proposed 250 home estate planned by the War Service Homes Commission acquired in 1920 shortly after the passing of the Act.

Later, the State Savings Bank itself took over operation of the programme which developed in scope throughout the Interwar period. Thousands of homes were constructed across Melbourne including an entire suburb in Port Melbourne in the late 1920s/early 1930s. It laid the ground for the establishment in 1938 of the Housing Commission of Victoria, which assumed responsibility for the provision of public housing in the State. The programme positioned the State as a major provider of residential home construction in the Interwar period, a phase of State intervention in the housing market that is not widely protected under the heritage overlay in the City of Hobsons Bay. (Criterion A)

The War Service Homes Commission Precinct is of representative significance as an intact group of economical, timber-framed versions of the popular bungalow idiom designed under the supervision of chief bank architect G B Leith for the State Savings Bank after WWI. Whilst unpretentious, they are differentiated with a range of detailing generally indicative of the Californian bungalow type and reflecting the underlying influence of an Arts and Crafts aesthetic on that style in their uses of 'natural' materials and vernacular detailing including the predominant use of weatherboards, shingling to the gable ends, terracotta tile clad roofs, with limited superfluous detailing, except to the windows.

Later, State Savings Bank designs would incorporate emerging trends or popular architectural styles in home design, a few of which are also represented in the precinct. (Criterion D)

Primary source

Spotswood Activity Centre Structure Plan Heritage Study 2023

This document is an incorporated document in the Hobsons Bay Planning Scheme pursuant to section 6(2)(j) of the *Planning* and Environment Act 1987

Number	Address	Grade
153	Hudsons Road	Contributory
154	Hudsons Road	Contributory
155	Hudsons Road	Contributory
160	Hudsons Road	Contributory
605	Melbourne Road	Contributory
607	Melbourne Road	Contributory
609	Melbourne Road	Contributory
613	Melbourne Road	Contributory
615	Melbourne Road	Contributory
617	Melbourne Road	Contributory
619	Melbourne Road	Contributory
621	Melbourne Road	Contributory
623	Melbourne Road	Contributory
627	Melbourne Road	Contributory
629	Melbourne Road	Contributory
631	Melbourne Road	Contributory
27	Reed Street	Contributory
29	Reed Street	Contributory
30	Reed Street	Contributory
32	Reed Street	Contributory
33	Reed Street	Contributory
34	Reed Street	Contributory
36	Reed Street	Contributory

Statement of Significance: Alloa Park Estate Precinct

Heritage Place:	Alloa Park Estate Precinct	PS ref no:	HO324



What is significant?

The single storey buildings at 154-156 – 170 Hall Street, Spotswood, constructed after the subdivision of the Alloa Park Estate in 1926, are significant to the City of Hobsons Bay.

Contributory elements:

The contributory places are:

• Nos 154-156, 158, 160, 162, 164, 166, 168A, 168B, 170 Hall Street, Spotswood.

The following original elements also contribute to the significance of the place:

- Subdivision pattern,
- Consistent setbacks,
- Original hipped or gabled roof forms,
- Tiled roofs, either terracotta or concrete,
- · Gabled ends with timber shingles, etc.
- Face brick and/or rendered chimneys.
- Wide ventilated eaves, some with exposed rafter ends,
- Intact walls of face brick and render,
- Intact timber-framed walls clad in timber boards,
- Timber framed-sash windows.
- Square box frame and bay windows,
- Leadlight to Interwar period places,
- Original/early front fences to nos 158, 160 and 170.

How is it significant?

The single storey buildings between 156 and 170 Hall Street, Spotswood are historically and aesthetically significance to the City of Hobsons Bay.

This document is an incorporated document in the Hobsons Bay Planning Scheme pursuant to section 6(2)(j) of the *Planning* and Environment Act 1987

Why is it significant?

The Alloa Park Estate Precinct is historically significant as it illustrates the attraction of Spotswood as a residential area in the Interwar period, when private and public investment was directed towards the suburb.

The northern part of the precinct originally formed the grounds of the red brick villa Alloa at 168 Hall Street, which was constructed in 1908 (affected by HO141). The grounds of Alloa were consolidated with a larger southern parcel by William James McNeilage and subdivided in 1926 as the Alloa Park Estate – a reduced curtilage was kept around Alloa equivalent to Lot 3 of the subdivision. Houses on the prime lots in the subdivision to Hall Street were subsequently constructed during the Interwar period beginning in the late 1920s, when the surrounding area was undergoing considerable development.

In 1961, the Hall Street frontage of Alloa was subdivided to create two lots (and a narrow driveway through to the substantive part of the site) which were subsequently developed with the extant gable roofed houses. This continued interest in the precinct area into the Post-WWII period is indicative of the ongoing residential and industrial activity that occurred in Spotswood during that period, when the suburb became a major centre in the petrochemical industry. The two phases of subdivision – 1926 and 1961 – remain readily identifiable. (Criterion A)

The Alloa Park Estate Precinct is aesthetically significant to the City of Hobsons Bay as a contained and cohesive group of fine and intact examples of Interwar and Post-WWII period architectural styles, seldom seem in such concentration within the municipality. The Interwar period places exhibit a confident display of domestic architectural styles popular during that period, including the Bungalow, Spanish Mission and Old English, while the Post-WWII period places are distinguished by the more retained aesthetic of the Moderne. (Criterion E).

Primary source

Spotswood Activity Centre Structure Plan Heritage Study 2023

Number	Address	Grade
154-156	Hall Street	Contributory
158	Hall Street	Contributory
160	Hall Street	Contributory
162	Hall Street	Contributory
164	Hall Street	Contributory
166	Hall Street	Contributory
168A	Hall Street	Contributory
168B	Hall Street	Contributory
170	Hall Street	Contributory

This document is an incorporated document in the Hobsons Bay Planning Scheme pursuant to section 6(2)(j) of the *Planning* and Environment Act 1987

Statement of Significance: Australian Glass Manufacturers' Housing Heritage Precinct

Heritage Place:	Australian Glass Manufacturers' Housing	PS ref no:	HO325
	Heritage Precinct		





Type 3







Type 1

What is significant?

The extant timber-framed residences to the west side of Bernard Street and the east side of Robb Street which were erected as workers housing for Australian Glass Manufacturers and were designed by the noted architectural firm Buchan, Laird and Buchan. Significant elements included the original tile clad (variegated terracotta or concrete) gable roofs, cream brick chimneys, timber-framed windows, and entry porches.

Contributory elements:

The contributory places are:

- Bernard Street (odd) 3, 5, 7, 11, 13, 19, 21
- Robb Street (even) 2, 4, 18, 26

This document is an incorporated document in the Hobsons Bay Planning Scheme pursuant to section 6(2)(j) of the *Planning* and Environment Act 1987

How is it significant?

The Australian Glass Manufacturers' Housing Heritage Precinct is of local historic and aesthetic significance to the City of Hobsons Bay.

Why is it significant?

Historically the houses constructed by Australian Glass Manufacturers in the precinct are significant as purpose-built workers housing that were erected at a time when the company was undergoing rapid expansion. Australian Glass Manufacturers, initially known as Melbourne Glass Bottle Works Co Ltd and now Australian Consolidated Industries (ACI), was one of the first major industries to locate in the area and is the oldest operating industrial complex in the Municipality. It was a major source of employment in Spotswood area, and the houses, located opposite the factory, are illustrative of the facilities provided by the company for its workers. The close proximity of the housing allowed workers to quickly attend to unexpected issues including machinery breakdowns and staffing shortfalls. Designed by Buchan, Laird and Buchan architects who were interested in good quality housing, the group of houses is an unusual example of company-sponsored housing in the Municipality. (Criterion A and B)

The single storey dwellings are of aesthetic significance as a cohesive group of houses designed by noted architects Buchan, Laird and Buchan. Consisting of three different designs which are largely distinguished by their roof form and plan, the houses are unified by their scale, material palette and detailing. The relatively modest timber houses are evocative of their construction period, consisting of intersecting masses and incorporating large windows, recessed porches and cream brick chimneys. Whilst there are other similar low-cost workers housing groups in the Municipality, they are mostly constructed of brick or concrete and date to the 1940s rather than the 1950s. (Criterion D).

Primary source

Spotswood Activity Centre Structure Plan Heritage Study 2023

Number	Address	Grade
3	Bernard Street	Contributory
5	Bernard Street	Contributory
7	Bernard Street	Contributory
11	Bernard Street	Contributory
13	Bernard Street	Contributory
19	Bernard Street	Contributory
21	Bernard Street	Contributory
2	Robb Street	Contributory
4	Robb Street	Contributory
18	Robb Street	Contributory
26	Robb Street	Contributory

Statement of Significance: Spotswood State School No. 3659

Heritage	Spotswood State School No.	PS ref no:	HO326
Place:	3659		



What is significant?

The main school building, especially the original 1914 section which forms the north, south and west sides of the courtyard. The 1929 addition adjoining the east of the original section is also of significance as is the 1929 caretakers' cottage located to the south-west corner. The Bristol building is contributory.

How is it significant?

The Spotswood State School No. 3659 is of historic, social and aesthetic significance to the City of Hobsons Bay.

Why is it significant?

The Spotswood State School is historically significant as the first purpose-built school in Spotswood. The school is one of few surviving public buildings in the Spotswood area. It was constructed at a time when the population of Spotswood rapidly increased due to the establishment of industries in the area. The later 1929 addition and caretaker's cottage as well as the surviving Bristol prefabricated unit reflect the rapid growth which continued in the area during the mid-20th century. (Criterion A)

Socially, the Spotswood State School is significant for its strong connections with the Spotswood community as the main place of learning for over 100 years. Both the establishment of a school in Spotswood and the construction of the purpose-built school were a result of the local community partitioning the government of the time. (Criterion G).

This document is an incorporated document in the Hobsons Bay Planning Scheme pursuant to section 6(2)(j) of the *Planning* and Environment Act 1987

The Spotswood State School is of aesthetic significance for being a relatively intact example of a modest Federation period school designed by the Public Works Department during the early 20th century. The courtyard plan of the original section as well as the banks of four large multi-pane windows were common features of schools of this period and reflect the concern at the time for a better, more hygienic school environment. The original material palate of red brick and roughcast render along with the pressed cement sign to the façade and prominent hipped and gable roof are characteristic of school buildings of the period. The design is distinguished by the relatively blank façade to Melbourne Road. The 1929 additions adopt the details of the original part reflecting the standard approach for additions to school buildings at the time. The 1929 caretaker's cottage is also an important part of the school complex and is a largely intact example of an Interwar period house. (Criterion E)

Primary source

Spotswood Activity Centre Structure Plan Heritage Study 2023

Number	Address	Grade
598	Melbourne Road	Contributory

Statement of Significance: Shops - 87-89 Hudsons Road, Spotswood

Heritage Place:	Shops - 87-89 Hudsons Road, Spotswood	PS ref no:	HO327
--------------------	--	------------	-------



What is significant?

The building at 87-89 Hudsons Road, Spotswood with shops at street level and residences above.

Contributory Elements

The elements of significance primarily relate to the external form, rendered finish to the front part of the building, and original fenestration pattern. The Interwar period shopfronts are also significant elements.

How is it significant?

The building at 87-89 Hudsons Road, Spotswood is of local historic and aesthetic significance to the City of Hobsons Bay.

Why is it significant?

Historically the building at 87-89 Hudsons Road, Spotswood is one of the earliest shops in the area and represents the first phase of development in Spotswood along with the early houses to the south end of Hope Street (HO151 & HO152) and the Spottiswoode Hotel (HO154). It was part of an optimistic phase of development associated with the establishment of industries in the area and the opening of the local railway station during the late nineteenth century. (Criterion A)

The two-storey building at 87-89 Hudsons Road is of aesthetic significance for being a mostly intact late 19th century shop and residence development in a broadly Italianate manner. The late Victorian period building is a good example of its type and addresses its corner location with classical detailing (parapet, pilasters, windows settings and panelled band below) of the rendered façade and east

This document is an incorporated document in the Hobsons Bay Planning Scheme pursuant to section 6(2)(j) of the *Planning* and Environment Act 1987

elevation. It is one of only a few early brick buildings in the area and also retains its Interwar period shopfronts largely intact. (Criterion E)

Primary source

Spotswood Activity Centre Structure Plan Heritage Study 2023

Number	Address	Grade
87	Hudsons Road	Contributory
89	Hudsons Road	Contributory

Statement of Significance: Baco Food Products

Heritage Baco Food Products Place:



What is significant?

The former Baco Food Products building at 121-129 Craig Street, Spotswood, constructed in 1948 for Baco Food Products, and later the site where Spring Valley Juices were first produced, is locally significant.

Contributory Elements

Significant elements include the following original or early elements:

- Hipped roof form,
- Rendered and concrete block elevations,
- Ribbed panels to Craig Street façade,
- Original openings with metal-framed windows with textured safety glass,
- Recessed entry with metal security gates and granolithic tiled flooring,
- Vehicle entrances to McNeilage and Ramsay Street elevations with metal roller door.

Elements that do not contribute to the significance of the place include the following non-original elements:

- Recent upper-level addition,
- Two awnings to west end of Craig Street façade,
- Infilled door to east end of Craig Street elevation.

This document is an incorporated document in the Hobsons Bay Planning Scheme pursuant to section 6(2)(j) of the *Planning* and Environment Act 1987

How is it significant?

The former Baco Food Products is historically and aesthetically significant to the City of Hobsons Bay.

Why is it significant?

The former Baco Food Products is historically significant as it illustrates the desirability of the Spotswood area for various types of industry in the post-WWII period.

Spotswood was established as a major centre for industry during the late 19th century, with new operations and existing concerns relocating from other parts of the city seeking vacant sites with water access and proximity to central Melbourne. Through the Interwar period, the enlargement of the Victorian Railway's facilities in the area and industrial sites like the immense Australian Consolidated Industries complex on Booker Street, further solidified this circumstance.

The Post-WWII period saw Spotswood become entrenched as key centre of industry and manufacturing in Melbourne, anchored by the established concerns including the Australian Glass Manufacturing site and buoyed by the large-scale development of petrochemical and refinery operations oil industry which developed south of Craig Street during the late interwar and post-WWII periods. The construction of the Baco Food Products building, a relatively small-scale manufacturing site for baking confectionary which later pivoted to bottling fruit juice, demonstrates this growth into a diverse industry nexus by this period. (Criterion A)

The former Baco Food Products is aesthetically significant as a well-resolved and largely intact example of an industrial building designed in the Functionalist style during the early post-WWII period. Typical of that style, the building has a largely unadorned expression to the exterior which reflects the internal function of the manufacturing programme.

The restrained expression of the Craig Street façade is typical of the Functional style with a pronounced horizontal emphasis provided by an extensive use of metal-framed windows in a distinct band and which is enhanced by the distinctive ribbed panels of the main rendered administrative section. The latter section is also distinguished the contrasting verticality of the off-centre entry bay that extends above the main level of the parapet and features a recessed entrance with a metal security gate and granolithic tiled entrance. (Criterion E).

Primary source

Spotswood Activity Centre Structure Plan Heritage Study 2023

Number	Address	Grade
121-129	Craig Street	Contributory